INSECTA MUNDI

A Journal of World Insect Systematics

0174

Review of the genus *Orizabus* Fairmaire in the United States of America (Coleoptera: Scarabaeidae: Dynastinae)

William B. Warner 1345 W. Gila Lane Chandler, Arizona 85224, USA

Date of Issue: April 22, 2011

William B. Warner

Review of the genus Orizabus Fairmaire in the United States

of America (Coleoptera: Scarabaeidae: Dynastinae)

Insecta Mundi 0174: 1-42

Published in 2011 by

Center for Systematic Entomology, Inc. P. O. Box 141874 Gainesville, FL 32614-1874 U. S. A. http://www.centerforsystematicentomology.org/

Insecta Mundi is a journal primarily devoted to insect systematics, but articles can be published on any non-marine arthropod. Topics considered for publication include systematics, taxonomy, nomenclature, checklists, faunal works, and natural history. Insecta Mundi will not consider works in the applied sciences (i.e. medical entomology, pest control research, etc.), and no longer publishes book reviews or editorials. Insecta Mundi publishes original research or discoveries in an inexpensive and timely manner, distributing them free via open access on the internet on the date of publication.

Insecta Mundi is referenced or abstracted by several sources including the Zoological Record, CAB Abstracts, etc. Insecta Mundi is published irregularly throughout the year, with completed manuscripts assigned an individual number. Manuscripts must be peer reviewed prior to submission, after which they are reviewed by the editorial board to ensure quality. One author of each submitted manuscript must be a current member of the Center for Systematic Entomology.

Managing editor: Paul E. Skelley, e-mail: insectamundi@gmail.com

Production editor: Michael C. Thomas & Ian Stocks, e-mail: insectamundi@gmail.com

Editorial board: J. H. Frank, M. J. Paulsen

Subject editors: G.B. Edwards, J. Eger, A. Rasmussen, F. Shockley, G. Steck, Ian Stocks, A. Van Pelt, J. Zaspel

Printed copies deposited in libraries of:

CSIRO, Canberra, ACT, Australia

Museu de Zoologia, São Paulo, Brazil

Agriculture and Agrifood Canada, Ottawa, ON, Canada

The Natural History Museum, London, Great Britain

Muzeum i Instytut Zoologiczny PAN, Warsaw, Poland

National Taiwan University, Taipei, Taiwan

California Academy of Sciences, San Francisco, CA, USA

Florida Department of Agriculture and Consumer Services, Gainesville, FL, USA

Field Museum of Natural History, Chicago, IL, USA

National Museum of Natural History, Smithsonian Institution, Washington, DC, USA

Zoological Institute of Russian Academy of Sciences, Saint-Petersburg, Russia

Electronic copies in PDF format:

Printed CD mailed to all members at end of year.

Florida Center for Library Automation: http://purl.fcla.edu/fcla/insectamundi

University of Nebraska-Lincoln, Digital Commons: http://digitalcommons.unl.edu/insectamundi/Goethe-Universität, Frankfurt am Main: http://edocs.ub.uni-frankfurt.de/volltexte/2010/14363/

Author instructions available on the Insecta Mundi page at:

http://www.centerforsystematicentomology.org/insectamundi/

Printed copies deposited in libraries (ISSN 0749-6737)

Electronic copies in PDF format (On-Line ISSN 1942-1354, CDROM ISSN 1942-1362)

Copyright held by the author(s). This is an open access article distributed under the terms of the Creative Commons, Attribution Non-Commercial License, which permits unrestricted non-commercial use, distribution, and reproduction in any medium, provided the original author(s) and source are credited. http://creativecommons.org/licenses/by-nc/3.0/

Review of the genus *Orizabus* Fairmaire in the United States of America (Coleoptera: Scarabaeidae: Dynastinae)

William B. Warner 1345 W. Gila Lane Chandler, Arizona 85224, USA wbwarner1@cox.net

Abstract. The Orizabus Fairmaire (Coleoptera: Scarabaeidae: Dynastinae: Pentodini) of the USA are reviewed. Orizabus pinalicus new species and O. mcclevei new species are described. Lectotypes are here designated for eight species names: Bothynus pyriformis LeConte, Pseudaphonus lucidus Casey, Orizabus snowii Horn, Orizabus cultripes Fairmaire, Orizabus isodonoides Fairmaire, Orizabus sallei Fairmaire, Orizabus fontinalis Casey, and Orizabus ponderosus Casey. Illustrations of diagnostic characters and a key to the five included species are presented. The Mexican species O. isodonoides and O. rubricollis Prell are also illustrated for comparison to the new species.

Introduction

The US species of the pentodontine genus *Orizabus* Fairmaire (Coleoptera: Scarabaeidae: Dynastinae) were reviewed (as *Cheiroplatys* Hope) by Saylor in 1946, and the entire genus was reviewed by Endrödi (1969, 1985) who recognized eight species as valid. Since then, Morón (1981), Delgado and Deloya (1990), Dechambre (1993), Ratcliffe (1994) and Delgado (2008) described one additional Mexican species each, Morón et al. (2003) described two more Mexican species, and recently Ratcliffe and Cave (2006, 2010) added nine Mexican and Central American species, and provided the most recent key to the genus. Ratcliffe and Cave (2010) also retrieved *O. ligyroides* from synonymy, bringing the total number of recognized species to 25.

With the two new species described herein, the USA fauna now consists of five species, all of which also occur (or are expected to occur) in Mexico.

Methods

Lengths and widths are dorsal view, straight-line measurements rounded to the nearest 0.5 mm, taken along the midline from the clypeal apex to the visible pygidial apex. Orientations for surfaces on appendages are given as if the appendages are extended in axes perpendicular to the longitudinal body axis (sensu Torre-Bueno 1978); the normally exposed (ventrally facing) faces of the posterior femora are therefore anterior, the femorotibial "knee" opens ventrally, and so forth. Numbering of elytral striae and intervals follows Vaurie (1960), so the sutural stria is the "first" stria, and the interval adjacent to it is the "first" interval; the next stria (moving toward the epipleuron) would be the second, and so forth.

Because of the high intraspecific variation present in many species, and the known presence of phenotypically similar "sister" species within the genus, lectotypes are designated for species originally described from syntype series so that the names are each fixed to a single specimen to preserve nomenclatural stability. Labels on lectotypes are cited verbatim within quotation marks, with a single slash denoting a new line on a label and a double slash denoting a new label. Additional information (e.g. label color) not printed on labels is included in brackets. Hand written labels or portions thereof are followed by [H]; typewritten labels or portions thereof are followed by [T].

Synonymies do not include mere listing of a species in a checklist. Original designators of synonymies here followed are cited in parentheses after the abbreviation "syn.". Primary types of all species described from US specimens were examined, as well as those of Fairmaire's (1878) species currently synonymized with *O. clunalis*.

Codens for collections are as follows: **ASUT** = Arizona State University, Tempe; **BYUC** = M.L.Bean Life Science Museum, Brigham Young University, Provo; **CASC** = California Academy of Sciences, San Francisco; **CNCI** = Canadian National Collection, Ottawa; **CSUC** = Colorado State University, Ft. Collins; **CUIC** = Cornell University, Ithaca; **EMEC** = Essig Museum of Entomology, University of California,

Berkeley; FSCA = Florida State Collection of Arthropods, Gainesville; LACM = Los Angeles County Museum of Natural History; MCZC = Museum of Comparative Zoology, Harvard University, Cambridge; MNHN = Muséum national d'Histoire naturelle, Paris; MTEC = Montana State University, Bozeman; OSUC = Ohio State University, Columbus; SEMC = Snow Entomological Museum, University of Kansas, Lawrence; TAMU = Texas A & M University, College Station; UAIC = University of Arizona, Tucson; UCDC = University of California, Davis; UCRC = University of California, Riverside; UNSM = University of Nebraska State Museum, Lincoln; USNM = National Museum of Natural History, Washington; and the private collections of: BCRC = B. C. Ratcliffe, Lincoln, Nebraska; CBBC = C. B. Barr, Berkeley, California; CSWC = C. S. Wolfe, Fort Worth, Texas (deceased); DACC = D. Ahart, Phoenix, Arizona; DCCC = D. Carlson, Sacramento, California; DGMC = D. G. Marqua, Fort Davis, Texas; EGRC = E. G. Riley, College Station, Texas; HAHC = H. F. & A. Howden (now accessioned to Canadian Museum of Nature, Ottawa); JEWC = J. E. Wappes, San Antonio, Texas; JHUC = J. Huether, Geneva, New York; JSCC = J. W. Saulnier, Indio, California; JSHC = J. S. Hunter III, Columbia, Missouri; PHSC = P. H. Sullivan, Sierra Vista, Arizona; RACC = R. A. Cunningham, Chino, California; SMCC = S. McCleve, Douglas, Arizona; and WBWC = W. B. Warner, Chandler, Arizona.

Diagnostic Characters and Definition of Terms

"Clypeal carina" is the transverse carina present in the apical one-third of the clypeus. It is formed by a medial continuation of the lateral marginal reflexion which does not continue marginally (past the carina) to the true clypeal apex. In some species the carina is apparently apical, and careful examination is required to find the obsolescent ("true") clypeal apex.

"Frontoclypeal tubercle" is the medial tumosity of the posterior clypeal margin, often also involving the adjoining frontal margin. It is present in all species and varies in shape among (and sometimes within) species from spiniform to conical to transversely subcarinate; in one (Mexican) species it is modified into a distinct, transverse carina.

"Marginal bead" of the pronotum is the narrow, raised marginal portion external to and defined by an incised submarginal line or row of coalescent punctures. In many species it is effaced along the posterior pronotal edge; in a few species it may be either complete or effaced. On the middle of the anterior pronotal margin it may be simple, weakly constricted, or posteriorly broadened into an obtuse angle or raised tubercle.

The protibiae also have important characters for separating species and species groups. In some species the protibiae are sexually dimorphic: edentate and blade-like in males and tridentate with the apex oblique in females. In other species both males and females have similar, tridentate protibiae with the apex oblique or transversely rounded, or (in some Mexican and Central American species) both sexes may have edentate, blade-like protibiae.

As with all fossorial scarabs, cephalic and tibial characters may be modified or lost through wear (e.g. tibial teeth as in Fig. 32). Very worn specimens of species or sexes with tridentate tibiae may appear to have the tibiae edentate; however in all such cases the characters are obviously worn. In extreme cases the protibiae may be worn to mere "nubs" (tarsi completely lost) and the clypeal carina and frontoclypeal tubercle may become completely effaced, indicated only by the abraded "scar" of their former basal connection.

Taxonomy

Orizabus Fairmaire 1878: 260, Horn 1885: 124, Prell 1914: 202, Casey 1915: 222, Endrödi 1969: 80, 1985: 243, Morón 1981: 129, Delgado and Deloya 1990: 301, Ratcliffe 1991: 272, 1994: 91, Dechambre 1993: 342, Ratcliffe and Cave 2006: 201, 2010: 1, Ratcliffe and Paulsen 2008: 450, Delgado 2008: 53. Genotype: Orizabus cultripes Fairmaire (1878), designated by Casey (1915: 178).

Cheiroplatys, Bates 1888: 320 (nec Hope 1837: 34), Fall 1905: 272, Arrow 1937: 37, Saylor 1946:16, Ritcher 1966: 138, Young 1969: 927.

Pseudaphonus Casey 1915: 210 (syn. with Cheiroplatys, Arrow 1937: 35), Ritcher 1944: 28. Genotype: Bothynus pyriformis LeConte (1847) by original designation.

Aztecalius Casey 1915: 228 as subgenus of *Orizabus* (syn. with *Cheiroplatys*, Saylor 1946: 17). Genotype: *Orizabus isodonoides* Fairmaire (1878) by original designation.

Diagnosis. Small to medium sized Pentodontini with oval to pyriform shape, convex; color reddish brown to black. Head with reflexion of lateral margins extending transversely across clypeus (not continuing on apical margin) to form straight to arcuate (in dorsal view) carina, carina obviously subapical to apparently apical, entire to strongly bidentate. Frontoclypeal suture with medial tubercle or transverse ridge. Antenna usually 10-segmented (9-segmented in some Mexican species). Mandibles lobiform to subrectangular, edentate, mostly to entirely covered by clypeus. Pronotum unmodified or with posterior edge of anterior marginal bead posteriorly produced at middle into triangular tubercle or point (or with free tubercle immediately behind anterior marginal bead at middle), anterior portion of disc often depressed behind tubercle. Elytron distinctly punctate-striate in nearly all species. Pygidium convex, smooth to punctate-scabrous (especially in lateral angles). Protibia with dorsal margin edentate (blade-like), bidentate, or tridentate; sexually dimorphic in many species.

Remarks. Orizabus brevicollis Prell was described from specimens supposedly collected in California and Mexico, and Endrödi (1969) designated a "California" specimen as lectotype. Despite intensive collecting in California during the nearly 100 years since Prell's (1914) description, no additional U.S. nor Baja California peninsular records have surfaced, yet many additional specimens have been collected in mainland Mexico. Prell's "Kalifornien" record probably refers to one of the several mainland Mexican localities called "California"—I have seen other mainland Mexican scarab species similarly labeled—or came from mislabeled specimens. In any event, the species should be removed from US faunal lists.

Key to Orizabus species of the United States of America

- Clypeal carina usually obviously bidentate in anterior view (unless worn; Fig. 1, 2, 12, 13, 37); female protibia tridentate, with apex oblique (Fig. 10, 37, 38); male with protibia blade-like, edentate (Fig. 8, 9, 12, 36); male genitalia and shape different; body normally longer than 19 mm
- Clypeal carina obviously subapical, in dorsal view straight (Fig. 5); pronotum with posterior marginal bead complete or only shortly interrupted at middle, anterior marginal bead with posterior edge angularly broadened at middle; antennal club obviously longer than distance between clypeal carina and frontal tubercle (Fig. 5); paramera with lateral tooth at about apical third (Fig. 20, 21)
 O. mcclevei new species
- Posterior edge of anterior pronotal bead in male posteriorly prolonged at midline into triangular tubercle (Fig. 1, 3, 36), in female usually at least obtusely angulate (bead medially broader; Fig. 37, 38); pronotal disc often with broad depression behind tubercle (lacking in most females);

- - Clypeus strongly narrowed, subtriangular, with lateral margins straight or weakly concave:

Orizabus clunalis (LeConte)

Fig. 1, 2, 26, 28, 36, 37; Map 1

- Aphonus clunalis LeConte 1856: 23. **Type**. Holotype female (MCZC #5720); type locality: "...found by Dr. Thos. H. Webb, of the Boundary Commission, and probably in the valley of the Gila." Given the species' habitat, this locality is most probably in mountainous pine forests of the east central portion of modern-day Arizona or adjacent area of New Mexico.
- Cheiroplatys clunalis Bates 1888: 321, Fall 1905: 272, Saylor1946: 17, Young 1969: 927.
- *Orizabus clunalis* Casey 1915: 226, Endrödi 1969: 85, 1985: 243, Morón 1981: 131, Delgado and Deloya 1990: 301, Morón et al. 2003: 7, Delgado 2008: 56, Ratcliffe and Cave 2006: 206, 2010: 1.
- Orizabus cultripes Fairmaire 1878: 261, Bates 1888: 321 (syn. Saylor 1946: 17). **Type. Lectotype** male (MNHN) here designated, labeled "Orizabus / cultripes / Fairm. / Orizaba[H] // Museum Paris / collection Léon Fairmaire / 1906[T, blue label] // SYNTYPE[T, red label] // LECTOTYPE[T] / Orizabus / cultripes / Fairmaire / des. W. B. Warner[H, red label]."
- Orizabus marginatus Fairmaire 1878: 262, Horn 1885: 125 (syn. Bates 1888: 321). **Type**. Type (apparently) not seen. Four specimens purportedly from the type series were received from MNHN, including three Sallé specimens labeled as syntypes, and one Palmer specimen with Bates (1888) "Biol. Cent. Amer." labels. All four specimens were 22-23 mm long vs. Fairmaire's description of "Long. 26 à 28 mill;" therefore no lectotype was designated from this series.
- Orizabus sallei Fairmaire 1878: 262 (syn. Bates 1888: 321). **Type. Lectotype** male (MNHN) here designated, labeled "Jalapa / Mexico[T] // ex museo / A. Sallé / 1897[T] // Museum Paris / ex coll. / R. Oberthur [T, blue label] // Orizabus / Sallei Fair[H] // LECTOTYPE[T] / Orizabus / sallei / Fairmaire / des. W. B. Warner[H, red label]."
- Orizabus snowi Horn 1885: 124 (syn. Bates 1888: 321). Type. Lectotype male (MCZC #3704) here designated, labeled "New Mexico / F. H. Snow [T] // Type No. [T] 3704 [H] / Orizabus / snowi [H] / G. H. Horn [T, red label] // Orizabus / Snowi / Horn [H] // LECTOTYPE [T] / Orizabus / snowi / Horn [H] / des. W. B. Warner [T], 1994 [H, red label]." Although Horn described this species from a series, the only other specimen associated with the lectotype in the Horn collection now at MCZC is labeled "Ari.". The LeConte collection (MCZC) contains one specimen from "S. Fe Canon, N.M., 7000 ft., Aug., 1880 (Snow)" and two unlabeled specimens determined as O. snowi which may be syntypes. Type locality: New Mexico.
- Orizabus fontinalis Casey 1915: 225 (syn. Saylor 1946: 17). **Type. Lectotype** male (USNM #48608) here designated, labeled "NM [T] // Casey / bequest /1925 [T] // Type USNM [T] / 48608 [H, red label] // fontinalis / Csy. [H] // LECTOTYPE [T] / Orizabus / fontinalis / Casey / des. W. B. Warner, 1994 [H, red label]". One female syntype is also present in the Casey collection (USNM). Type Locality: Jemez Springs, New Mexico.
- Orizabus frontalis Saylor (nomen nudum) 1946: 17, nec Casey 1915: 225.
- Orizabus ponderosus Casey 1915: 225 (as "ponderosae"; syn. Saylor 1946: 17). **Type**. **Lectotype** male (USNM 48607) here designated, labeled "Albuquerque / N. M.: Snow / August 1894 [T] // Casey / bequest / 1925 [T] // Type USNM [T] / 48607[H, red label] // Orizabus / ponderosus / Csy. [H] // LECTOTYPE / Orizabus / ponderosus / Casey / des.W. B. Warner, 1994 [H, red label]". Twelve syntypes (5 male, 7 female) are present in the Casey collection (USNM).

Diagnosis. Length 19.0 to 26.0 mm, width 11.0 to 14.5 mm. Large for genus, parallel sided to wider behind but not distinctly pyriform. Clypeus parabolic with apex broadly rounded; clypeal carina obviously subapical, bidentate, teeth rounded, usually separated by more than a dorsal eye width (Fig. 1, 37); maximum dorsal eye width usually less than 1/4 of minimum dorsal interocular width. Pronotum with posterior marginal bead distinct (in all US specimens examined). Male with dorsal margin of protibia edentate, bladelike; pronotum anteromedially with perceptible to large depressed area, anterior marginal bead posterodorsally prolonged at midline into triangular tubercle; paramera (Fig. 26, 28) without apical incisure, but with weak lateral tooth subapically, apex incompletely sclerotized, appearing "fleshy".

Female with dorsal margin of protibia tridentate, its apex oblique (Fig. 37); pronotum with posterior margin of anterior marginal bead varying from subangularly broadened to forming tubercle as in males, disc without or with weak anteromedial depressed area behind tubercle.

US Distribution. See Map 1. Many records from AZ, NM, and western TX. Single "state only" records were seen from Colorado and Kansas (the latter in the Horn collection at MCZC); but because no recent material from those states was seen, I consider the data as suspect until confirmed. Endrödi's (1985) Ohio record is erroneous, and several old "El Paso," TX, records possibly were extended from mountains in the vicinity as the desert habitat in El Paso is unlikely to support this species.

Specimens Examined. 1074; see appendix for locality data.

Remarks. *Orizabus clunalis*, although similar in size and general habitus to *O. ligyroides*, may be immediately differentiated from that species by its parabolic clypeus and obviously subapical clypeal carina with widely spaced teeth. *Orizabus ligyroides* has a triangular clypeus and apparently apical carina with contiguous teeth. Additionally, specimens of *O. ligyroides* tend to have larger eyes (maximum dorsal width usually between one-third to one-fourth of minimum dorsal interocular width), and the clypeus (posterior to the carina) in lateral view is much thicker than in specimens of *O. clunalis*, and have a stronger marginal carina (fresh specimens). In *O. clunalis* the clypeus is only about half as thick (in lateral view) as that of *O. ligyroides*, the marginal carina often being weak or effaced (compare Fig. 1-4).

The US populations of *O. clunalis* form a subcontinuous cline in gross morphology from west to east where western populations are typical (muted pronotal fossa and tubercle, smooth pygidium; Fig. 1, 37), and eastern populations are of the "snowi" form originally described by Horn as a distinct species. The latter form (Fig. 36) tends to have a deeper pronotal depression, more pronounced pronotal and cephalic tubercles, and a moderately punctate pygidium. Some females from the Chisos Mountains in Texas lack the angular expansion of the anterior pronotal marginal bead, and have shorter antennal clubs than specimens from more western (or northern) localities. Males from the same series, however, are easily referred to *O. clunalis*.

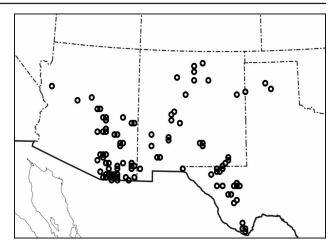
Additionally, a small, reddish brown form of this species (which Casey (1915) described as "O. fontinalis") occurs sporadically in New Mexico and occasionally elsewhere. Macroscopically this form looks very different (color, size) from "typical" O. clunalis; but it does not differ otherwise in any important characters, and usually forms only a part of any one population, with intergrades to the more typical form for the area.

Saylor listed both *O. marginatus* and *O. snowi* as "New Synonymy" in his 1937 revision; however, previously Bates (1888) had clearly established both synonymies. Several morphologically distinct forms from south of the US border are currently placed under "clunalis" in collections, and the species as defined at present appears to possibly represent a species complex. Detailed analysis of material from south of the US border may reveal a need to revise the above synonymy. Several neotropical species (under the current classification) are also very similar externally to *O. clunalis*; but with the removal of *O. ligyroides* from synonymy, the US populations appear to be conspecific.

Cheiroplatys verticalis Fall (1905:272) was listed by Saylor (1946) as a new synonym of O. clunalis, a status that was accepted by subsequent authors. However, as correctly noted by Casey (1915), the holotype of C. verticalis is actually a small female Xyloryctes jamaicensis (Drury). Saylor (1946) also incorrectly listed Orizabus parvitarsis Casey (1915:227) as a synonym of O. clunalis. Examination of Casey's

holotype female revealed that, except for having a complete posterior pronotal marginal bead, it is referable to *Orizabus rubricollis* Prell.

In the US this species usually inhabits pine, oak, and juniper woodlands, mostly at elevations of 1500 m and higher (up to 3000m or more) where it may be attracted to lights at night. In oak and juniper zones it is sympatric with *O. ligyroides*, which replaces *O. clunalis* at lower elevations. Young (1969) described feeding activity of a swarm of *O. clunalis* on *Pinus engelmannii* Carr at 7200 ft (2200 m) in the Chiricahua Mountains, Arizona. The beetles apparently emerged from the soil at dusk and fed on the pine needle tips for 25 minutes before dispersing. Given that this species is common in pine forests but rapidly becomes rare as one descends through lower elevation life zones,



Map 1. Orizabus clunalis.

in Arizona it may be primarily a pine feeding species. However, I have also taken large numbers of *O. clunalis* in prairie habitat near Tucumcari, New Mexico, and there are a few records from similarly unforested areas of western Texas. I have seen three locality records that appear to be from the Gulf Coast areas of southeastern Texas. The data labels on two of these specimens appear to be from student collections, so pending reliable verification, these records are assumed to be erroneous.

Orizabus ligyroides Horn

Fig. 3, 4, 27, 29, 38; Map 2

Orizabus ligyroides Horn 1885:125, Ratcliffe and Cave 2010:1. **Type**. Holotype female (MCZC #3705); type locality: "...collected by Mr. Morrison in Arizona".

Diagnosis. Length 19.0 to 27.5 mm, width at humeri 9.0 to 12.5 mm, widest width 11.0 to 16.0 mm. Large for genus, parallel sided to wider behind but not distinctly pyriform. Clypeus subtriangular, with apex narrowly rounded; clypeal carina apparently apical, distinctly bidentate, teeth rounded, contiguous such that carina appears medially cleft (Fig. 3, 38). Maximum dorsal eye width usually between 1/3 and 1/4 of minimum dorsal interocular width. Pronotum with posterior marginal bead distinct (in all US specimens examined). Male with dorsal margin of protibia edentate, bladelike; pronotum anteromedially with perceptible to large depressed area, anterior marginal bead posterodorsally prolonged at midline into conical tubercle; paramera without apical incisure, essentially identical to those of *O. clunalis*, but with lateral subapical "tooth" (a short carina) usually less evident, and apex usually more oblique (Fig. 27, 29).

Female with dorsal margin of protibia tridentate, its apex oblique; pronotum with posterior margin of anterior marginal bead subangularly broadened or forming tubercle as in male, disc without or with weak anteromedial depressed area.

US Distribution. AZ, NM, southwestern KS, western TX. The New Mexico, Texas, and Kansas localities are all new state records.

Specimens Examined. 1135; see appendix for locality data.

Remarks. Bates (1888) apparently synonymized *O. ligyroides* as the female of *O. clunalis*, a status that has been carried on by all subsequent authors until Ratcliffe and Cave (2010) recently resurrected *O. ligyroides* without comment. In fact, the type specimens of both species are females. *Orizabus ligyroides* inhabits desert grassland, prairie, and oak and juniper woodland habitats at elevations between about 1000 and 1800 m. In intermediate elevations (oak and juniper woodland) it may be taken at light along with *O. clunalis* which it resembles in size and genital form. It may immediately be differentiated from

that species, however, by its thicker (in lateral view), subtriangular (in dorsal view) clypeus and apparently apical clypeal carina with contiguous teeth (compare Fig. 1-4, 36-38).

The different habitat preferences of *O. ligyroides* and *O. clunalis* are illustrated by comparing locality records for both species from the Cave Creek drainage in the Chiricahua Mountains, Arizona. The proportion of specimens collected from the vicinity of Portal at the canyon's mouth, ver-

Table 1. Habitat preferences of *O. ligyroides* and *O. clunalis* illustrated by comparing locality records from the Cave Creek drainage in the Chiricahua Mountains, Arizona.

elevation:	1400-1600 m	1600-1800 m	>1800 m
species	Portal & vic.	SWRS & vic.	above SWRS
O. clunalis	72	77	52
O. ligyroides	551	53	0

sus the proportion of specimens collected near or above the AMNH Southwestern Research Station five miles up the canyon, is essentially reversed for the two species (Table 1). Collecting bias between the species is not a factor as the adults are of similar size and color, and had not been recognized as distinct since Bates' (1888) synonymy. Portal is at the ecotone between mesquite-creosote bush grassland that surrounds the mountains and oak-juniper woodland which begins at the mountain base and is replaced by pine forest at higher elevations. The Southwestern Research Station is located in mixed juniper-oak-pine association. *Orizabus ligyroides* also occurs in the desert grasslands below Portal; however, the grasslands are relatively poorly collected. Portal *O. clunalis* records may result from beetles flying down-hill from more montane locations; high elevation habitats are only a short distance "as the crow flies" from lowland habitats because of the mountain's steep grade. Or, these records may represent *O. clunalis* following the cooler riparian habitat of Cave Creek to a lower elevation; Portal is also essentially the end of the dense broadleaf canopy that occurs along the more montane portions of the creek.

Given the differences in clypeal shape and habitat type from that of *O. clunalis*, *O. ligyroides* adults probably do not feed on coniferous plants. Common plants where most *O. ligyroides* have been found include grasses, mesquite (*Prosopis* sp.), juniper (*Juniperus* sp.) and oaks (*Quercus* sp.).

Interestingly, the *O. pyriformis-O. mcclevei* pair is analogous to the *O. ligyroides-O. clunalis* pair, with the grassland species (*O. pyriformis*) having a more angular clypeus with apical carina, and the more montane *O. mcclevei* having a parabolic clypeus with subapical carina. Perhaps the narrowed clypeus and apparently apical carina is an adaptation for feeding on grasses.

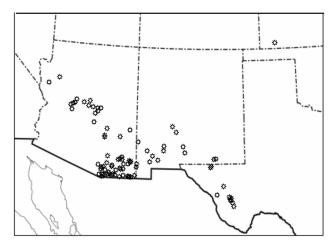
Orizabus pinalicus new species

Fig. 8, 10, 12, 13, 22, 30

Types. Holotype male and allotype female labeled: "Pinal Peak, Gila Co., Ariz., 7600', in oak + aspen litter, J. C. Bequaert".

Paratypes (23 males, 35 females) from the following localities: USA: Arizona: "Gila Co., Pinal Mts., vi, F. H. Parker"; same except "vii-20-1947"; same except "vii-31-1936"; same except "viii-7-1938" (6);

same except "viii-21-1935" (8); same except "viii-22-1935" (2); same except "ix-1-1932"; same except "ix-7-1936" (5); same except "ix-19-1935"; same except "vii, Duncan, Parker"; same except "vi-4-1933, elev. 7800 ft." (2); same except "vii-7-1979, sawmill"; same except "viii-17-1932, R. A. Flock" (3); same except "vi-12-1932, 7000 ft."; same except "vi-26-1932" (2); same except "vii-9-1936, E. D. Ball"; "base of Pinal Mts., D. K. Duncan" (2); "Gila Co., Pinal Mts., Pinal Peak, 2304m, vi-27-1979, S. McCleve"; "Globe, vii-1930, Duncan Coll."; same except "vi-5-1964, Stephan leg."; same except "viii-1937, Parker" (2); "Payson, ix-3-1938, at light"; "Gila Co., (Sierra Ancha Mts.), Workmen Ck., 21 mi. S. Young, viii-7-1988, W.B.Warner"; "Gila Co., 8 mi. S. Wkmn Cr. [=Workmen Ck.], 5-8-1964, J. Williams"; "Graham Co., Graham Mt.,



Map 2. Orizabus ligyroides.

viii-1972, R. Lenczy"; "Graham Co., Pinaleno Mt., Wet Cn., ix-16-1972, D. Richman"; "Graham Co., Pinaleño Mts., Wet Cyn., vi-12-1979, 1840 m, S. McCleve"; "Graham Co., Pinaleno Mts., Hwy. 366, 9.7 mi. W jct. Hwy. 191, Wet Canyon, vi-18-1994, E. Barchet, ex pit fall trap"; "Wet Cyn., Peña Lena [sic] Mts., iv-7-1961, F. Werner"; "Graham Mts., Wet Cyn., vi-21-1975, K. Stephan"; same except "vi-24-1972" (2); "Graham Mts., viii-9-1955, 7000', Butler-Noon"; "Graham Co., Galiuro Mts., Ash Cyn., viii-16-17-1982, 1600 m, S. McCleve, G. E. Ball, D. Maddison".

Additional specimens examined but not designated as paratypes (6): Arizona: "Cochise Co., Portal, viii-4-1973, L. L. Lampert, light" (FSCA); "Cochise Co., Chiricahua Mts., Ash Spring, vii-9-1976, at light, McCleve & Daneker" (SMCC). Texas: "Chisos Mts., vi-1931"; "Chisos Mts., Juniper Canyon, vii-8-1928, F. M. Gaige" (USNM); same except "vii-11-1928" (USNM); "Brewster Co., Big Bend Park, vii-7-1937, R. H. Baker" (USNM).

Holotype and allotype are deposited in the Florida State Collection of Arthropods, Gainesville. Paratypes or specimens are deposited in the collections of ASUT, CASC, CNCI, FSCA, SEMC, TAMU, UAIC, UCDC, BCRC, HAHC, SMCC, RACC, and WBWC.

Diagnosis. Clypeal carina bidentate, teeth separated by more than a dorsal eye width; protibia of male edentate, of female tridentate with apex oblique; anterior margin of pronotum not posteriorly expanded, disc without broad concavity behind anterior margin; male with paramera apically incised.

Description. Holotype male, length 18.5 mm, width at humeri 8.0 mm, widest width (apical fourth of elytra) 10.5 mm. Color dark reddish brown; body elongate, rounded behind, sides rather straight and converging from posterior one-fourth of elytra to anterior one-third of pronotum. Head closely punctatorugulose except at base and in narrow area along posterior base of transverse clypeal carina. Clypeus subsemicircular, outer margin weakly reflexed behind transverse carina, sinuate at base of ocular canthus; transverse carina at apical one-fifth of clypeus, carina obtusely emarginated to form two widely separate lobes, highest laterally; frontoclypeal suture subangulate (angle opening anteriorly) to low medial tubercle, clypeal side of tubercle slightly overhanging front. Eyes small, in dorsal view maximum width about one-sixth as wide as minimum dorsal interocular width. Pronotum about one-sixth wider than long, broadest near posterior angles, lateral margins converging but rather straight until more rapidly converging in anterior one-third; posterior margin vaguely trilobed, anterior angles slightly obtuse; posterior angles broadly rounded but nearly right; marginal bead continuous, inner edge of posterior bead angularly emarginate at middle, inner edge of anterior marginal bead not posteriorly produced; disc without anteromedial fovea; contiguously variolately punctate anteriorly, punctures becoming smaller and sparse posteriorly; midline nearly impunctate in posterior half. Scutellum parabolic, impunctate. Elytron distinctly umbilicately striate-punctate, impunctate between striae except in more or less single rows in anterior half of first interval, posterior half of second interval, between humeral and apical umbones in third interval, and in posterior two thirds of fourth and fifth intervals. Epipluron distinct to about apical one-fifth, of nearly even width throughout. Pygidium convex, transversely subtriangular, basal margin convexly arcuate; apex narrowly truncate; subapical edge of disc forming transverse gibbosity which overhangs excavated apical submargin; disc scabriculously punctulate, sculpture strongest basally (especially in basal angles), surface becoming smoother and shiny medioapically. Venter with thoracic sternites and coxae densely setigerously punctate, setae ferrugineous; metasternite glabrous medially. Abdominal sternites each with transverse row of setigerous punctures, row mediodiscal in basal sternites, apicomarginal in apical sternite, medially effaced in penultimate three sternites; penultimate sternite about twice as long as each more proximal sternite; apical sternite apicomedially emarginate. Protibia with dorsal margin edentate, blade-like, apex acute (Fig. 8). Metatibia with submedial transverse carina distinct, but with ventral terminus not forming angular tooth. Paramere (Fig. 22, 30) apically notched because of ventrally excavated "shelf" in apical one-fourth, shelf in lateral view lunulate.

Allotype female: length 20.0 mm, width at humeri 9.0 mm, widest width 11.5 mm. Similar to male except abdomen more convex; pygidium less convex, with free submargin impressed each side of apex; apical abdominal sternite longer and not apicomedially emarginate. Protibia tridentate with apex oblique (Fig. 10).

Variation. Paratypes: Length male 17.0 to 19.5 mm, female 17.0 to 21.5 mm; width at humeri male 7.5 to 8.0 mm, female 7.0 to 9.5 mm; widest width male 10.5 to 11.0 mm, female 10.0 to 12.0 mm. Color varies widely from (most commonly) medium reddish brown to piceous. Surface sculpture varies moderately in intensity. Body shape varies between more parallel-oblong to moderately pyriform. Many males have the area immediately proximal to the external parameral "shelf" set with one to several small mucronate tubercles.

Non-paratypes: The two large, piceous female specimens collected in the Chiricahua Mts., Arizona, (Portal and Ash Spring) differ from more northern specimens in having smoother and less convex elytral striae and intervals, finer punctuation, and in having the first interval punctate in the anterior two-thirds. The Chisos Mts., TX, males have the anterior pronotal marginal bead posteriorly expanded slightly at the midline in the form of a small deflexed angle. The Chisos Mts. specimens also are larger than average (males = 19.5 to 21.5 mm, female = 22.5 mm long), have the frontoclypeal tubercle spiniform, and the males have larger mucronate tubercles in the area immediately proximal to the parameral "shelf". The darker color and stronger armature are similar to differences seen in males of *O. clunalis* and *O. pyriformis* from that general area and may be parallel adaptations to the local environment.

Etymology. This species is named both for the type locality and its common habitat described by the Spanish locality name, "pinal" or pine forest.

US Distribution. Mountains of southeastern and central AZ, and western TX; expected to occur in the mountains of southern New Mexico, and Sonora and Chihuahua, Mexico, as well.

Remarks. Among the US species of *Orizabus*, *O. pinalicus* is distinguished by the following combination of characters: obviously subapical, broadly bilobed clypeal carina; complete pronotal marginal bead that is not tuberculate nor (usually) angularly expanded at its anterior midpoint; apically acute/oblique protibiae which are edentate in males and tridentate in females, and the unique male genitalia.

Orizabus pinalicus is similar in external facies to the Mexican species O. rubricollis Prell, especially the Chisos Mts. specimens here provisionally included in O. pinalicus. They differ in being more pyriform and smaller on average, in having a complete posterior pronotal marginal bead (O. rubricollis has the posterior marginal bead effaced normally), and in minor sculptural differences. The general male genital form of both species (Fig. 22, 25, 30, 31) is also similar in that the paramera are both apically and more proximally cleft or toothed; however, the apical cleft is much less developed, and the "shelf" which forms the teeth is much shorter and more appressed in O. pinalicus. In O. rubricollis this structure is nearly perpendicular to the (in dorsal view) thinner paramera, and in lateral view it is arcuate (in O. pinalicus it is nearly straight). Additionally, females of O. rubricollis have edentate protibiae as in males (Fig. 11); O. pinalicus females have tridentate protibiae (Fig. 10). Interestingly, a species in a related genus, Xyloryctes splendidus Prell, also has paramera similar to those of O. rubricollis; the parameral similarity of O. pinalicus and O. rubricollis may be coincidental. Additional material from the mountains of northern Mexico is needed to provide evidence of the true relationship of these two taxa.

As with the Chisos Mts. specimens, the two females from the Chiricahua Mountains, Arizona, appear to be slight variants of this species, but could represent a distinct taxon. Additional material which includes males from the area should clarify the status of that population.

This species rarely, if ever, comes to light. It is a mountain species collected primarily above 1600 m in pine forests or along riparian areas in juniper woodland. I collected one female on an overcast day at about noon on a dirt road through ponderosa pine forest. The beetle was upside down and slowly flailing its legs as it attempted to right itself. Numerous *O. clunalis*, but no additional specimens of *O. pinalicus*, were collected at light that night in the same locality.

Orizabus pyriformis (LeConte)

Fig. 6, 16, 17, 32-34; Map 3

Bothynus pyriformis LeConte 1847: 88. **Type**. **Lectotype** female (MCZC#3718) here designated, labeled "[pale green disc] // Type [T] / 3718 [H, red label] // Aphonus / pyriformis / Lec. [H] // LECTOTYPE [T] / Bothynus / pyriformis / LeConte [H] / des. W. B. Warner [T], 1994 [H, red label]." The LeConte

collection contains two specimens with data similar to those of the lectotype; these specimens are here considered syntypes. Type locality: "Habitat ad furcationem fluminis Platte: habitat etiam in Oregon." The type locality is here restricted to: Nebraska, forks of the Platte River.

Aphonus pyriformis, LeConte 1856: 21.

Pseudaphonus pyriformis, Casey 1915: 211.

Cheiroplatys pyriformis, Saylor 1946: 18; Ritcher 1966: 138.

Orizabus pyriformis, Endrödi 1969: 89, 1985: 246, Morón 1981: 136, Delgado and Deloya 1990: 305, Ratcliffe 1991: 272, Dechambre 1993: 342, Ratcliffe and Paulsen 2008: 451, Ratcliffe and Cave 2010: 11.

Pseudaphonus debiliceps Casey 1915: 211 (syn. Saylor 1946: 18). **Type**. Holotype female (USNM #48610); type locality: Colorado.

Pseudaphonus ovalis Casey 1915:212 (syn. Saylor 1946: 18). **Type**. Holotype (USNM#48611); type locality: Ft. Wingate, New Mexico.

Pseudaphonus repens Casey 1915:212 (syn. Saylor 1946: 18). **Type**. Holotype female (USNM #48613); type locality: Santa Fe, New Mexico.

Pseudaphonus lucidus Casey 1915:213 (syn. Saylor 1946: 18). **Type.Lectotype** female (USNM#48614) here designated; labeled "COLO [T] / 506 [H] // Casey / bequest / 1925 [T] // Type USNM [T] / 48614 [H, red label] // lucidus / Csy. [H] // LECTOTYPE / Pseudaphonus / lucidus / Casey / des. W. B. Warner, 1994 [H, red label]". Four (2 males, 2 females) of the additional specimens in the Casey collection have data consistent with Casey's description (they are also the only others with USNM type labels); these four are here considered to be syntypes.

Pseudaphonus puncticollis Casey 1924:335 (syn. Saylor 1946: 18). **Type**. Holotype female (USNM #48612); type locality: Denver, Colorado.

Diagnosis. Length 12.5 to 19.0 mm; width at humeri 6.0 to 9.0 mm, widest width 8.0 to 12.0 mm. Body shiny, very convex and pyriform (Fig. 16, 17), reddish brown to piceous. Head strongly narrowed to rounded or truncate apex; clypeal carina high, straight to shallowly emarginate in anterior view, in most specimens anteriorly concavely weakly angulate in dorsal view, straight in others; apparently apical to slightly subapical (Fig. 6, 32). Pronotum strongly narrowed to acute or subacute anterior angles; disc without anterior fovea, densely punctate, especially anterolaterally; anterior margin with posterior edge of bead not posteriorly prolonged at midline; posterior margin subtrilobate, with bead mostly to entirely effaced. Elytron with strial punctures coarse, shallow, umbilicate. Pygidium densely punctulate to punctatorugulose, punctures usually becoming sparser apically. Male with dorsal margin of protibiae tridentate as in female, apex transversely rounded (subtruncate). Paramera thin in dorsal view, submedially weakly dentate on external margin (Fig. 33, 34).

US Distribution. NE, SD, WY, CO, NM, TX, KS, AZ. The Arizona, Kansas, South Dakota, Texas, and Wyoming localities are all new state records.

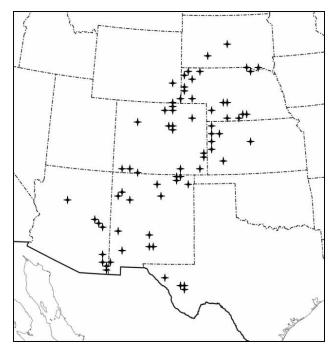
Specimens Examined. 239; see appendix for locality data.

Remarks. Orizabus pyriformis is easily told from other US species except O. mcclevei by its smaller size, strongly pyriform shape, more densely sculptured pygidium, and protibiae which are apically subtruncate to transversely rounded and tridentate in both sexes. From O. mcclevei (and other species) it may be separated by the usually obtusely angulate (in dorsal view) and apparently apical clypeal carina, pronotum with mostly to completely effaced posterior marginal bead, longer paramera with weak submedial tooth, and antennal club which is shorter than the clypeus. Additionally, the frontoclypeal tubercle and prosternal process are usually more conical in O. pyriformis (though the frontoclypeal tubercle is occasionally transversely so), whereas in O. mcclevei the tubercle is normally broader and transversely subcariniform, and the prosternal process is usually more laterally compressed apically. In very worn specimens of O. pyriformis, the clypeal tubercle (and adjacent frontoclypeal suture) may appear as a rounded-- though obviously abraded-- transverse carina. It is possible that Saylor's (1946) Colorado record for O. isodonoides refers to such a specimen.

Specimens of *O. pyriformis* from the southern extent of its range (*e.g.*, Fig. 6) tend to have a broader clypeal apex (especially in females) and hence a longer clypeal carina. Male genitalia of specimens from the most southern localities also tend to have apically more subfalcate paramera.

The unusual facies of this species--reminiscent of the genus *Aphonus* LeConte--prompted Casey (1915) to erect a separate genus (*Pseudaphonus*) to receive it. Unpublished DNA evidence developed by D. Hawks and A. B. T. Smith (2005, pers. com.) indicates that *O. pyriformis* may indeed belong with *Aphonus* rather than *Orizabus*. The "*Aphonus* phenotype characters" (transversely rounded protibial apex, pyriform shape, distinct genital form) are also shared by *O. mcclevei*, *O. isodonoides*, and *O. ratcliffei* Delgado. Further work on the *Aphonus-Orizabus-Xyloryctes* complex of genera may result in a different placement of these species; however, that determination is beyond the scope of the present paper.

The larva was described by Ritcher (1944, 1966). *Orizabus pyriformis* is primarily a grassland species and has been taken at light, but remains relatively uncommon in collections.



Map 3. Orizabus pyriformis.

Orizabus mcclevei new species

Fig. 5, 14, 15, 20, 21, 35

Types. Holotype male and allotype female labeled: "NM: Hidalgo Co., Peloncillo Mts., Clanton Draw, vii-7-1991, 5500', UV lite [sic], S. McCleve".

Paratypes (36 males, 46 females) from the following localities: USA, Arizona: "Cochise Co., Douglas, vii-3-1971, at light, S. McCleve"; "Cochise Co., Rucker Canyon, vii-28-1977, D. Ahart"; "Cochise Co., Chiricahua Mts., N. Fork Rucker Cyn., vii-1-1978, at light, S. McCleve"; "Cochise Co., Guadalupe Canyon, elev. 4300 ft., vii-26-1976, P. Jump". Colorado: "Baca Co., Sand Canyon, vii-13-1991, W. Cranshaw, M. Kippenhan, B. Kondratieff, D. & M. Leatherman, & P. Opler" (3); "Costilla Co., H Rd., 3 mi. E of Mesita, viii-21-1993, Kondratieff, Al-Ayedh & Stone"; "Las Animas Co., Purgatoire River, Lockwood Arroyo, vii-2-1989, B. Kondratieff & J. Welch"; "Powers Co., Two Buttes Dam, vii-21-1990, U.V.L., P. A. Opler". New Mexico: same data as holotype (3); same except "vii-6-1988, R. Gordon" (2); "Cherry Cr. campground N of Silver City, 7100 ft. elev., vii-25-1972, at light, S. McCleve"; same except: "vii-26-1972"; "Grant Co., Silver City, vii-1973, R. Lenczy" (5); "Roberts Lake, 30 mi. NE Silver City, 6100', viii-1-3-1973, E. Lindquist"; "Corona, vi-20-1952, R.H. & L. D. Beamer, W. LaBerge, A. Wolf, C. Liaug, C. Winer" (3); "Otero Co., James Canyon campground, Lincoln National Forest, BL, viii-19-1982, R. Turnbow"; "Valencia Co., 20 mi. W Los Lunas, Carrizon Arroyo, viii-1-20-1977, S. & J. Peck" (2); "Las Vegas, Near Hot Springs, 7000 ft., vii-1882, F. H. Snow"; "Pecos, viii-18"; "Albuq., Wickham"; "Placitas, viii-9-1972, P. M. Jump"; "Sierra Co., N fork of Palomas Creek, 33 mi. N of Williamsburg, viii-10-1990, R. Durfee"; "Socorro Co., 22 mi. E San Antonio, sand hills, vii-25-1996, Wappes & Huether (5)"; same except: "vii-25-26-1996" (10); "Santa Rosa, viii-11-1973, R. Battelle". Texas: "Tex."; "Jeff Davis Co., Davis Mountain Resort, 5800 ft, v-25-1994, D. G. Marqua"; same except: "v-28-1994"; same except: "vi-14-1994" (2); same except: "vi-16-1991"; same except: "vi-22-1992"; same except: "vi-26-1992; same except: "vii-4-1993"; same except: "vii-5-1992"; same except: "vii-14-1994" (5); same except: "vii-22-1991"; same except: "vii-23-1986"; same except: "vii-3-1993"; same except: "viii-3-1991"(2); same except: "viii-3-1990"; same except: "viii-6-1991"; same except: "viii-18-1987"; same except: "viii-22-1993"; same except: "D. Marqua house, viii-8-1992, BL, W. Godwin, E. Riley, D. Marqua"; same except: "Davis Mtns. Resort area, vii-15-1994, C. Wolfe"; "Jeff Davis Co., Davis Mtns., Madera Cyn., vii-9-1993, D. G. Marqua"; "Jeff Davis Co., Madera Canyon rest stop, vi-11-1991, C. S. Wolfe" (3); "Jeff Davis Co., vic. Davis Mts., vii-19-22-1995, J. Huether" (2). Mexico, Durango: "Hwy. 45, 5 mi. N Rodeo, 6 mi. W, vii-16-1984, 4980 ft., S. McCleve & P. Jump, UVL".

Holotype and allotype are deposited in FSCA. Paratypes are deposited in the collections of ASUT, BCRC, CNCI, CSUC, DACC, DGMC, CSWC, EGRC, EMEC, FSCA, HAHC, JHUC, MCZC, RACC, SEMC, SMCC, TAMU, UAIC, UCRC, UNSM, USNM, and WBWC.

Diagnosis. Head with clypeal carina transverse, straight; antennal club longer than distance between frontoclypeal tubercle and clypeal carina; anterior pronotal margin at middle with bead posteriorly prolonged into obtuse angle; protibia tridentate, with apex transversely rounded to subtruncate; paramera laterally dentate at about apical third.

Description. Holotype male, length 15.5 mm, width at humeri 7.5 mm, widest width (apical one-third of elytra) 9.5 mm. Color reddish brown; body convex, pyriform (Fig. 14). Head with frons and clypeus punctatorugulose; frontoclypeal tubercle transverse, about two-thirds as wide as frontoclypeal suture, in anterior view obtusely angulate to medial summit. Clypeus parabolic, expanding behind antennal insertions, apex reflexed; clypeal carina transverse, edentate, obviously subapical (slightly proximal to apical fourth of clypeus). Antennal club five-fourths length of clypeus, elongate-luniform in apical view. Pronotum half as long as elytra, disc confluently variolately punctate anteriorly, punctures becoming smaller and sparser posteriorly, mostly impunctate along midline; anterior angles subobtuse, marginal bead complete except posterior margin anterior to scutellum where bead is continued as line of discrete punctures; posterior edge of anterior marginal bead posteriorly broadened to obtuse angle at midline. Scutellum parabolic, impunctate, midline weakly impressed. Elytra broad (length 11:9 width), distinctly umbilicately striate-punctate, impunctate between striae except in more or less single rows in basal two-thirds of first interval, posterior half of second interval, between humeral and apical umbones in third interval, and in posterior half of fourth and fifth intervals. Epipleuron distinct to about level of pygidium, of nearly even width throughout. Pygidium convex, transversely subtriangular, basal margin convexly arcuate; apex narrowly truncate; subapical edge of disc forming transverse gibbosity overhanging excavated apical submargin; free (=apical) margin with bead complete; disc scabriculously punctulate in basal half, shallowly sparsely punctulate in apical half. Venter with prosternite glabrous except anteromedial apex and on conical but laterally compressed prosternal process, other thoracic sternites, episternites, mesepimera and posterior coxae densely villously punctulate, setae ferrugineous; metasternite glabrous medially. Abdominal sternites each with transverse row of setigerous punctures, row mediodiscal in basal sternites, apicomarginal in apical sternite; penultimate sternite about twice as long as each more proximal sternite; apical sternite apicomedially emarginate. Legs: protibia with apex narrowly rounded-truncate (Fig. 5), ventral spur arising at about middle, nearly half as long as tibia; dorsal margin tridentate, apical 2 teeth closer together than middle and basal teeth; basal tooth slightly proximal to middle of tibia. Metatibia with submedial transverse carina distinct, but with ventral terminus not forming angular tooth. Paramera (Fig. 20, 21) in lateral view narrowed to about half width of base and deflexed in apical half, with weak dorsal tooth at about apical third; in dorsal view strongly narrowed and very thin in apical half.

Allotype female: length 17.0 mm, width at humeri 8.0 mm, widest width 10.5 mm. Similar to male except abdomen more convex; pygidium less convex, with free submargin impressed each side of apex; apical abdominal sternite longer and not apicomedially emarginate.

Variation. Length (males and females) 15.5 to 18.0 mm, width at humeri 7.0 to 9.5 mm, widest width 9.0 to 11.5 mm. Other than in size and slight differences in surface sculpture, the specimens examined show little variation. The male from Durango is less heavily punctate and has the lateral pronotal margins slightly more arcuate than in US specimens, but otherwise (including genitalia) is similar.

Etymology. I am pleased to name this new species in honor of Scott McCleve of Douglas, Arizona, who first provided me with specimens of this new species.

Remarks. This species is similar in size, shape, and general genital form to *O. pyriformis*, however it is easily differentiated from that species by its longer antennal clubs, obviously subapical and straight clypeal carina, broadly transverse frontoclypeal tubercle, shorter, more deflexed paramera, and pronotum with (usually) subobtuse anterior angles, angularly broadened (at midline) anterior marginal bead, and a more or less complete posterior marginal bead. *Aphonus texanus* Gill and Howden is also similar in size and dorsal facies, but has a more finely and densely sculptured ("shagreened") pygidium, different male genitalia, obsolescent frontoclypeal tubercle, and tridentate (when not worn) clypeal carina. *Orizabus mcclevei* also is somewhat similar to *O. isodonoides*; however, *O. isodonoides* has broader antennal clubs (in apical view), a transverse carina instead of a clypeal (albeit transverse) tubercle, pronotum lacking the medially broadened anterior marginal bead, in males a medial pronotal tubercle separate from and immediately posterior to the anterior marginal bead with a more or less distinct and broad concavity posterior to the tubercle (Fig. 18), and less strongly deflexed paramera which in dorsal view are more strongly "bowed" and have the external tooth more developed (Fig. 23, 24).

Nothing is known of the biology of *O. mcclevei* other than that it is attracted to lights at night, and that it is primarily (but not entirely) a montane species.

Orizabus isodonoides Fairmaire

Fig. 7, 18, 19, 23, 24

Orizabus isodonoides Fairmaire 1878: 263; Horn 1885: 125, Endrödi 1969: 86, 1985: 244,

Morón 1981: 135, Delgado and Deloya 1990: 305, Morón et al. 2003: 7, Delgado 2008:56, Ratcliffe and Cave 2010: 1. **Type. Lectotype** male (MNHN) here designated; labeled "Toluca [T] // Type [T] // Orizabus isodonoides Fair. [H] // Mexico / Salle coll. [T] // Orizabus / isodonoides / apud Sallé Fairm.[H] // H.W.Bates / Biol. Cent. Amer.[T] // museum Paris / ex coll. / R. Oberthur[T, blue label] // syntype[T, red label] // LECTOTYPE[T] / Orizabus / isodonoides / Fairmaire / des. W. B. Warner[H, red label]". Fairmaire apparently described this species from a series of specimens based on the measurements he gave ("—Long. 14 à 16 mill."); however, the lectotype is the only syntype I examined.

Cheiroplatys isodonoides, Bates 1888: 322, Fall 1905: 272, Saylor 1946: 18. Orizabus (Aztecalius) isodonoides, Casey 1915: 228.

Remarks. Saylor's (1946) record of *Orizabus isodonoides* Fairmaire from Colorado is suspect, and so is not included in the key above. I have not been able to locate this specimen in the USNM nor in the Saylor material at CASC, and do not believe the species occurs north of Mexico. Because Saylor based the record on a single female, and specifically mentioned "the two large and entire clypeal carinae are distinctive," it is probable that he misidentified a specimen of *O. mcclevei* (e.g. compare Fig. 15 and 19), or a worn specimen of *O. pyriformis*. If *O. isodonoides* does indeed occur in the US, it can be told from other species by its distinct, transverse frontoclypeal *carina* (instead of tubercle) even in fresh specimens (Fig. 7), unior bisinuate dorsal margins of the male protibiae (tibiae with two or three weak lobes), different pronotal shape (Fig. 18, 19), broader, subovate (in apical view) antennal lamellae, and in males (all but the very smallest individuals), a noticeable anteromedial pronotal tubercle that is *separate* from the anterior marginal bead (Fig. 7, 18), as well as the paramera (Fig. 23, 24). The anterior marginal bead is *not* angularly wider at the middle, and in males (and some females) a broad depression is usually evident behind the pronotal tubercle.

Acknowledgments

I thank the following institutions and individuals for graciously loaning specimens from their personal collections or providing access to material in their care: R. D. Gordon and N. Vandenberg (USNM), L. Kimsey (UCDC), P. Perkins (MCZC), A. Smetana (CNCI), J. Liebherr (CUIC), the late M. A. Cazier (ASUT), C. A. Olson (UAIC), E. G. Riley (TAMU), M. C. Thomas and P. E. Skelley (FSCA), the late J. Ashe (SEMC), C. B. Barr (EMEC), S. Frommer (UCRC), R. R. Snelling (LACM), C. A. Triplehorn (OSUC), M. A. Ivie (MTEC), S. M. Clark (BYUC), D. Kavanaugh and N. Penny (CASC), B. C. Kondrotieff (CSUC), D. Ahart, D. Carlson, R. Cunningham, H. F. Howden, J. Huether, D. G. Marqua, S. McCleve, B. C. Ratcliffe, J. W. Saulnier, P. H. Sullivan, J. S. Hunter, J. E. Wappes, and the late C. S. Wolfe. I am

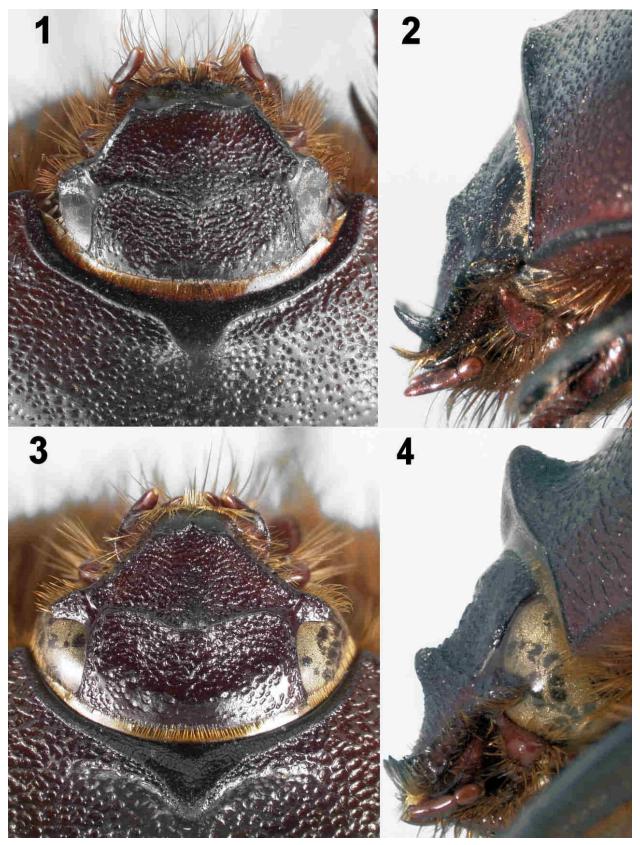
indebted to R.-P. Dechambre (MNHN) for a loan of Fairmaire types, and to M. C. Thomas and P. E. Skelley for allowing me access to the FSCA imaging system via which the figures were obtained. Brett C. Ratcliffe, M.J. Paulsen, and P. K. Lago kindly reviewed drafts of the manuscript and offered valuable suggestions for its improvement.

Literature Cited


- Arrow, G. J. 1937. Systematic notes on beetles of the subfamily Dynastinae, with descriptions of a few new species in the British Museum collection (Coleoptera). Transactions of the Royal Entomological Society of London 86(3): 35-57.
- Bates, H. W. 1886-1890. Coleoptera: Pectinicornia and Lamellicornia. Biologia Centrali-Americana 2(2): 1-432.
- Casey, T. L. 1915. A review of the American species of Rutelinae, Dynastinae and Cetoniinae. Memoirs on the Coleoptera 5: 1-394.
- **Dechambre, R.-P. 1993.** Un nouvelle espéce du *Orizabus* du Mexique (Coleoptera, Dynastidae). Bulletin de la Société entomologique de France 98(4): 342.
- **Delgado, L. 2008.** A new species of *Orizabus* (Coleoptera: Scarabaeidae) from Mexico, new records, and a revised key to the species. Annals of the Entomological Society of America 101: 53-57.
- **Delgado, L., and C. Deloya. 1990.** Una especie nueva de *Orizabus* Fairmaire, 1878 de México (Coleoptera: Melolonthidae; Dynastinae). Anales del Instituto de Biologia, Universidad Nacional Autonoma de Mexico, Serie Zoologia, 61(2): 301-306.
- **Endrödi, S. 1969.** Monographie der Dynastinae. 4. Tribus Pentodontini (Coleoptera, Lamellicornia). 1. Amerikanische Pentodontini. Entomologische Abhandlungen 37: 4-5, 80-91.
- Endrödi, S. 1985. The Dynastinae of the world. Series Entomologica 28: 1-800 p.
- Fairmaire, L. 1878. Description de coléoptères nouveaux d'Amérique. Revue et Magasin de Zoologie, ser. 3, 6: 260-270.
- **Fall, H. C. 1905.** New species of Coleoptera, chiefly from the Southwest. The Canadian Entomologist 37: 270-276.
- **Hardy, A. R. 1991.** A catalog of the Coleoptera of America north of Mexico. Family: Scarabaeidae, subfamilies: Rutelinae and Dynastinae. USDA Agriculture Handbook 529-34b: 1-56.
- **Hope, F. W. 1837.** The coleopterists' manual, containing the lamellicorn insects of Linnaeus and Fabricius. H. G. Bohn; London. 121 p.
- **Horn, G. H. 1885.** Descriptions of new North American Scarabaeidae. Transactions of the American Entomological Society 12: 117-128.
- **LeConte**, **J. L. 1847.** Fragmenta entomologica. Journal of the Academy of Natural Sciences of Philadelphia, ser. 2, 1(1): 71-93.
- **LeConte, J. L. 1856.** Notice of three genera of Scarabaeidae found in the United States. Proceedings of the Academy of Natural Sciences of Philadelphia 8(1): 18-25.
- Morón, M. A. 1981. Una nueva especie Mexicana de *Orizabus* Fairmaire, 1878. (Coleoptera, Melolonthidae, Dynastinae). Folia Entomológica Mexicana 47: 129-138.
- Morón, M. A., A. M. Tapia, and A. Aragón. 2003. Two new species of the genus *Orizabus* Fairmaire (Coleoptera: Scarabaeidae: Dynastinae) from southern and central Mexico. Zootaxa 176: 1-8.
- Prell, H. 1914. Beiträge zur Kenntnis der Dynastinen X (Col.). Entomologische Mitteilungen 3: 197-226. Ratcliffe, B. C. 1991. The scarab beetles of Nebraska. Bulletin of the University of Nebraska State
- Ratcliffe, B. C. 1991. The scarab beetles of Nebraska. Bulletin of the University of Nebraska State Museum 12: 1-333.
- Ratcliffe, B. C. 1994. *Orizabus subaziro*, a new species from Mexico (Coleoptera: Scarabaeidae: Dynastinae). Coleopterists Bulletin 48(1): 91-93.
- Ratcliffe, B. C., and R. D. Cave. 2006. The dynastine scarab beetles of Honduras, Nicaragua and El Salvador (Coleoptera: Scarabaeidae: Dynastinae). Bulletin of the University of Nebraska State Museum 21: 1-424.
- Ratcliffe, B. C., and R. D. Cave. 2010. New species of *Orizabus* Fairmaire (Coleoptera: Scarabaeidae: Dynastinae: Pentodontini) from Mexico and Guatemala, with a revised key and checklist of the species in the genus. Insecta Mundi 0127: 1-16.

- Ratcliffe, B. C., and M. J. Paulsen. 2008. The scarabaeoid beetles of Nebraska. Bulletin of the University of Nebraska State Museum 22: 1-570.
- Ritcher, P. O. 1944. Dynastinae of North America with descriptions of the larvae and keys to genera and species (Coleoptera: Scarabaeidae). Kentucky Agricultural Experiment Station Bulletin 442: 1-27.
- Ritcher, P. O. 1966. White grubs and their allies. Oregon State Monographs 4: 1-219.
- **Saylor, L. W. 1946.** Synoptic revision of the United States scarab beetles of the subfamily Dynastinae, No. 2: Tribe Oryctini (part). Journal of the Washington Academy of Sciences 36(1): 16-21.
- Torre-Bueno, J. R. de la. 1978. A glossary of entomology. Lebrecht & Cramer; Monticello. 336 p.
- **Vaurie, P. 1960.** A revision of the genus *Diplotaxis* (Coleoptera, Scarabaeidae, Melolonthinae) Part 2. Bull. American Museum of Natural History 120: 165-433.
- **Young, R. M. 1969.** Field notes on a feeding swarm of *Cheiroplatys clunalis*. Annals of the Entomological Society of America 62: 927-928.


Received March 25, 2011; Accepted April 5, 2011.




Figures 1-4. Dorsal and right lateral views of head and anterior third of pronotum: 1-2) O. clunalis. 3-4) O. ligyroides.




Figures 5-7. Dorsal views of head and anterior third of pronotum (males): **5)** O. mcclevei holotype. **6)** O. pyriformis (Texas). **7)** O. isodonoides.




Figures 8-9. Dorsoanterior views of male head and pronotum: 8) O. pinalicus holotype. 9) O. rubricollis.



Figures 10-11. Dorsoanterior views of female head and pronotum: 10) O. pinalicus allotype. 11) O. rubricollis.



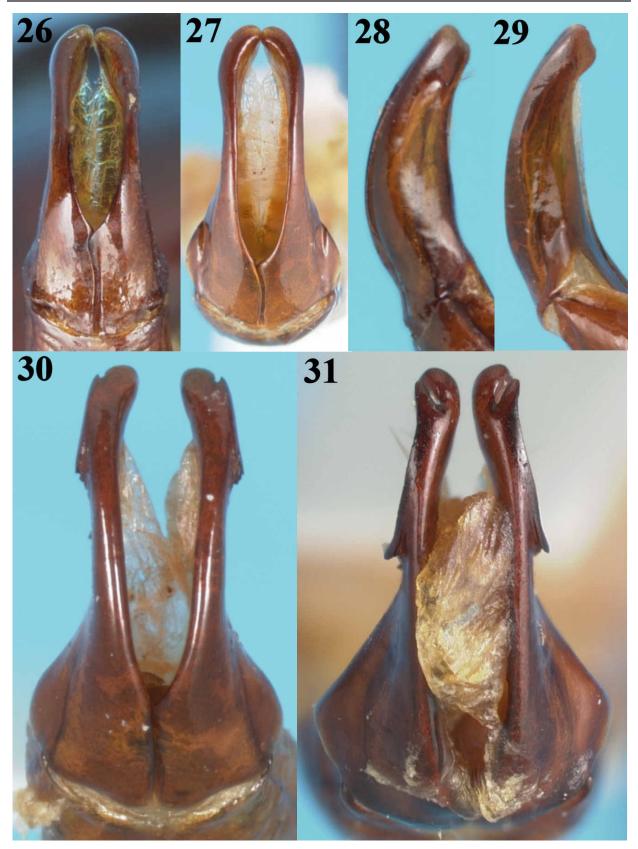
 $\textbf{Figures 12-15}. \ Dorsal\ habitus: \textbf{12)}\ O.\ pinalicus\ holotype.\ \textbf{13)}\ O.\ pinalicus\ allotype.\ \textbf{14)}\ O.\ mcclevei\ holotype.\ \textbf{15)} \\ O.\ mcclevei\ allotype.$




 $\textbf{Figures 16-19.} \ Dorsal\ habitus: \textbf{16)}\ \textit{O.\ pyriformis}\ male.\ \textbf{17)}\ \textit{O.\ pyriformis}\ female.\ \textbf{18)}\ \textit{O.\ isodonoides}\ male.\ \textbf{19)}\ \textit{O.\ isodonoides}\ male.$



Figures 20-25. Dorsal and lateral views of paramera: 20-21) O. mcclevei holotype. 22) O. pinalicus holotype. 23-24) O. isodonoides. 25) O. rubricollis.




Figures 26-31. Dorsal and lateral views of paramera: 26, 28) O. clunalis. 27, 29) O. ligyroides. 30) O. pinalicus holotype. 31) O. rubricollis.



Figures 32-35. Orizabus spp. **32-34)** O. pyriformis: **32)** Female (Colorado) dorsal view of head and anterior pronotum. **33-34)** Dorsal and lateral views of paramera. **35)** O. mcclevei allotype, dorsal view of right protibia.



 $\textbf{Figure 36.} \ Orizabus \ clunalis: \textbf{Anterolateral view of male (Texas) head and pronotum.}$



 $\textbf{Figures 37-38.}\ \ Dorsal\ view\ of\ female\ head\ and\ anterior\ pronotum:\ \textbf{37)}\ O.\ clunalis\ (Arizona),\ \textbf{38)}\ O.\ ligyroides.$

APPENDIX

In the distribution data that follow, multiple records for the same locality with the same general information are grouped, with names and dates from different labels separated by semicolons. If more than a single specimen for a given date or collector has been seen, the number of specimens is noted parenthetically following the given datum. Where there are more than three collectors in grouped data, the collectors are listed as "various" if sufficient room for the names is lacking. In long series from one locality where one or two collectors predominate, those collectors may be listed before "various."

No. State County Locality Orizabus pyriformis (LeConte)	te County Local	Local (LeCo	ity inte)	Date	Misc. Data	Collectors
no data	lata					
AZ Chiricahua M.	Chiricahua M.	Chiricahua M.		vii-14-1936		J.N.Knull
	Showlow	Showlow		viii-29-1958		M.W.Nielson
AZ White Mts.	White Mts.	White Mts.		vii; x-193		D.K.Duncan
AZ Cochise Co. Apache		Apache		ix-8-1970		P.H.Sullivan
AZ Cochise Co. Price Cn., Chiricahua Mt.		Price Cn., Chiricahua	Mt.	vii-1981		R.Lenczy
AZ Cochise Co. San Simon		San Simon		vi-29-1956		M.A.Cazier
Coconino Co.	ò.	Rt. 40, Williams Range	er Station	iv-27-1996	7200,	J. Saulnier
Navajo Co.	,	1 mi. E Lakeside		viii-12-1978	at light	S.McCleve
AZ ravapai Co. Frescou CO		rrescon		VIII-22-1978		D.Anan
CO Arboles	Arboles	Arboles		v-26-1935	,0009	
CO Denver	Denver	Denver				
CO Denver	Denver	Denver		vi-13-1938		R.W.L.P.,C.W.D.
CO Happy Canyon	Happy Canyon	Happy Canyon		v-5-1929		
CO Hartman	Hartman	Hartman		vi-14-1937	at light	
CO So. Park Rgn.	So. Park Rgn.	So. Park Rgn.		viii-25		E.J.Oslar
CO Baca Co.				vi-1939		R.Landburg
CO Conj. Co. Valley Upper San Juan	Valley	Valley Upper San Juan		viii-13-15-1885		
CO Custer Co.						T.D.A.Cockerell
CO Garfield Co. Glenwood Spr.		Glenwood Spr.				Wickham
CO Huerfano Co. Lathrops St. Pk., 3 mi. W Walsenburg		Lathrops St. Pk., 3 mi. V	W Walsenburg	vii-28-30-1977	grass-sage-juniper 2100m	S.Peck
CO Jefferson Co. Golden		Golden		iv-1938; ix-6-1937		RotgerC.R.
CO La Plata Co. vicinity of Durango		vicinity of Durango		vii-23-viii-8-1885	55-7000 ft.) ft.
CO Larimer Co. CR 44H along Buckhorn Ck., 3.1 mi. W of CR 27; viii-19-1993	Co.	CR 44H along Buckhorn	Ck.,3.1 mi. W	of CR 27; viii-19-1	993	D.Leatherman
Larimer Co.	Co.	Ft. Collins		vi-17-1901; vi-24-1922	1922	
CO Larimer Co. Horsetooth Mtn. Trail		Horsetooth Mtn. Trail		v-12-1993		S.Fitzgerald
CO Larimer Co. Lory St. Park		Lory St. Park		iv-10-1977	,0009	D.L.Wagner
CO Los Animas Co. Spool Ranch, Gotera Cyn.	Los Animas Co. Spool Ranch, Gotera C.	o. Spool Ranch, Gotera C	yn.	v-24-1994		P.A.Opler
CO Los Animas Co. 15 mi. NE of Trinidad	Los Animas Co. 15 mi. NE of Trinidad	o. 15 mi. NE of Trinidad		iv-5-1991		D.Leatherman
CO Montezuma Co. Mesa Verde National Park	Montezuma Co. Mesa Verde National	o. Mesa Verde National	Park	vi-1927		C.Cottam
	Washington Co. Akron	o. Akron		vii-24-1931	at light	
Weld Co.		Greeley		1988		E.Bernklay
CO Weld Co. Pawnee Natl. Grassland		Pawnee Natl. Grasslan		vi-15 (2); vii-6; vii-11; vii-12; vii-29	vii-29 pitfall, blt (5)	various

No.	Stat	No. State County]	Locality	Date	Misc. Data	Collectors
Oriz	apns	pyriformis (Orizabus pyriformis (LeConte), continued			
7	00	Weld Co.	Pawnee Natl. Grasslands, CPER	vi-12-1988	pitfall trap	T.A.Ebert
_	00	Weld Co.	Pawnee Grassland Pasture, Nunn	9261		R.Kumar, J.Lloyd
7	00	Weld Co.	Pawnee Grassland Pasture Range, Nunn iv-30-1971	lunn iv-30-1971	under dead Circium plants	. L.Rogers
-	00	Weld Co.	Central PlainsExp. Range, 8 mi. N Nunnviii-30-1976	Vunnviii-30-1976		J.A.Scott
9	KS					
-	KS	Cheyenne Co.			3300 ft.	F.X.Williams
2	KS	Cheyenne Co.	Wheeler	vi; vii		M.Slagle
-	KS	Cheyenne Co.		vi-13-1924		A.F.Slatterthwait
-	KS	Finney Co.	Garden City	viii-10-1970		G.F.Hevel
	KS	Thomas Co.			3150 ft.	F.X.Williams
4	KS	Greeley Co.			3550 ft.	F.X.Williams
-	KS	Russell Co.		viii-1921		
-	KS	Sherman Co.			3690 ft.	F.X.Williams
_	KS	Wallace Co.		viii-11-1926; viii-16-1926	-16-1926	W.Benedict (2)
3	KS	Wallace Co.			3000 ft.	F.H.Snow
-	KS	Wallace Co.			3440 ft.	F.X.Williams
	NE		Eustis	vi-15-1943	gr.	H.Howden
2	NE		Harrisburg	viii-4; viii-5		R.H.Wolcott (2)
-	ZE	Boyd Co.	Spencer	vii-2-1931		G.E.Hudson
∞	NE	Box Butte Co.		$vi-12-1971$ (3); v_i	vi-12-1971 (3); vii-2-1971 (3); vii-2-1975 (2)	
n	NE	Box Butte Co. Alliance	Alliance	vi-28-1971	at light	
3	NE	Chase Co.	Imperial	vi-11-1992		C.&K.Messenger
2	NE	Cheyenne Co.		vi-17-1971; vi-19-1975	1975	
_	NE E	Custer Co.	Ansley	vi-30-1949		P.&C.Vaurie
4	NE	Custer Co.	Broken Bow	vi-11-1954		W.Burkholder
-	NE	Dawes Co.	Crawford	6-iiiv		R.H.Wolcott
2	NE	Furnas Co.	Oxford	vi-4-1918		
5	NE	Holt Co.	Spencer Dam	vi-15-21-1974		
2	NE	Kearney Co.	Minden	v-18-1918; viii-4-1952		R.R.Dreisbach; R.W.Dawson
	N E	Phelps Co.	Holdridge (sic)	vi-26-1947		
3	NE	Red Willow Co.McCook	o.McCook	v-31-1971 (2); vi	v-31-1971 (2); vi-11-1971 at lights (3)	B.C.Ratcliffe (3)
B	NE	Scotts Bluff Co. Mitchell	o. Mitchell	vii-16-1915; vii-2	vii-16-1915; vii-20-1916; vii-24-1916	L.M.Gates; C.E.Mick
_	NE	Sheridan Co.	Gordon	vii-20-1955	at light D.W.S.S	D.W.S.Sutherland
-	NE	Sioux Co.				

No.	Stat	No. State County	Locality	Date	Misc. Data	Collectors
Crix	Sagas	s pyriformis (<i>Orizabus pyriformis</i> (LeConte), continued			
-	NE		Agate	vi-9-1924		H.J.Ball
4	NE	Sioux Co.	Monroe Canyon	vii-6-1971; vii-1	vii-6-1971; vii-10-1971 (3) at light (4)	B.C.Ratcliffe (4)
— °	NE	Sioux Co.	Pine Ridge	v-31-1901		R.H.Wolcott
0 (ININI		í			
m	Z		Bent	vi-1-15-1927 (2); vi-15-30-1927	vi-15-30-1927	
_	ΣZ		Ft. Wingate			J.D.Sharman
7	\sum_{i}		Koehler	(5); viii-11-1913	V.L.Wildermuth (5); W.R.Walton; D.J.Caffrey	Walton; D.J.Caffrey
2	$\sum_{i=1}^{N}$		prairie near Koehler	(2); viii (3)		H.F.Wickham
2	$\sum_{i=1}^{N}$		Koehler Junct.	viii-12-13-1913; ix-26-x-10-1913	ix-26-x-10-1913	E.R.Kalmbach (2)
7	$\sum_{i=1}^{N}$		Lake Burford	vi-5-1918; vi-17-1918	-1918	A.Wetmore (2)
21	Σ		Maxwell	iv-22-1917; v-7-1	iv-22-1917; v-7-1917 (2); v-26-1917; vi-2-1917; vii-4-1916 (3);	17; vii-4-1916 (3);
				vii-14-1915 (2); v	vii-14-1915 (2); vii-26-1950 (7); vii-26-1950 (3); vii-26-1950	(3); vii-26-1950 various
	Z		Pinedale, Navaho [sic] Res.	vii-21-1948		L.C.Wyman
	$\sum_{i=1}^{N}$	Catron Co.	10 mi. N. Apache Cr.	vii-24-1972		W.E&C.A.Triplehorn
3	Σ	Colfax Co.	Raton	viii-25-1970	at lights	B.C.Ratcliffe
quant(Σ	Dona Ana Co.		viii-15-1989	UVBL 4200°	G.Forbes
3	Σ	Grant Co.		viii-1932		R.T.Kellogg
4	$\sum_{i=1}^{N}$	Grant Co.	Silver City	vii-1973		R.Lenczy
-	Σ	Hidalgo Co.	Lordsburg	vii-2-1956	at light	H.&A.Howden
_	Σ		10 mi. N Rodeo	viii-6-1968		L.D.&M.D.Anderson
_	Σ		Rt. 42, 32.6 mi. SE Co. rd. NF	ix-15-1979		G.S.Forbes
-	Σ	Lincoln Co.	Carrizozo	ix-10-1961		P.D.Hurd
-	Σ	McKinley Co.	3 mi. N Prewitt	vii-10-1978		G.Ettershank
-	Σ Z		Rio Arriba Co. Heron Bay St. Pk.	vi-5-1981	MV light	M.Kaulbars
_	Σ		o. Las Vegas	vi-9-1947		E.C.Nord
-	$\sum_{i=1}^{N}$	San Miguel Co	San Miguel Co. Las Vegas HS	viii-19-1901		Barber & Schwarz
2	Σ	Taos Co.	Taos	no date; vii-10-1929	129	G.P.Engelhardt
_	\sum_{i}	Torrance Co.		ix-1925		C.H.Martin
2	$\sum_{i=1}^{N}$	Torrance Co.	Laguna de Perro, off US 60	viii-1-1993		S.Fitzgerald, et al
2	Z	Union Co.	Clayton Lk., 12 mi. NW Clayton	vii-15-1959	at light	R.F.Smith
3	SD		Badlands at Cedar Pass	vi-13-1953		C.P.Alexander
-	SD	Bon Homme C	Bon Homme Co., 5 mi.N.Running Water	vii-16-22-1994	at blacklight	S.W.Lingafelter
	SD	Haakon Co.	Nowlin	vii-11-14-1991		M.L.Jameson
2	ΤX					

UV light(24) 7600'(24) various

viii-6-1966; viii-7-1966

Collectors		D.J.&J.N.Knull	D.L. Tiemann	W.D.Shepard	J.E.Wappes	C.S.Wolfe (2)	A.E.Parshall		P.A.Opler		CALTA CATA CATACA CECAL CA
				5700,	5500,						771
Misc. Data						-1991					
Date		vi-24-1956	vii-16-1936	viii-1-2003	vii-17-1996	vii-9-1993; vii-11-1991	vi-15-1970	viii-9-1974	iv-20-1985	v-15-1944	A CITAC CITAC
Locality	Orizabus pyriformis (LeConte), continued	Davis Mts.	Sierra Blanca	13 mi. E. Alpine	TX Jeff Davis Co. Loop 166, Wood Picnic Area	TX Jeff Davis Co. Madera Canyon Rest Stop	Yoder	Cheyenne	Pine Bluffs	Guernsey	CAMP COURT CITE CONT THE COLLECTION CHICA COLLECTION TO COLLEGE TO
No. State County Locality	zabus pyriformis (1 TX 1	TX Hudspeth Co. Sierra Blanca	TX Jeff Davis Co. 13 mi. E. Alpine	TX Jeff Davis Co.	TX Jeff Davis Co.	WY	WY Laramie Co.	WY Laramie Co.	WY Platte Co.	
No.	Ori			4	2	2			1	-	7

Specimens reviewed from collections of: ASUT, BYUC, CNCI, CSUC, CSWC, DACC, EMEC, HAHC, JEW, JSCC, MCZC, OSUC, PHSC, SEMC, TAMU, UAIC, UCRC, UNSM, USNM, SMCC, WBWC.

Orizabus clunalis (LeConte)

Chiricahua M. Madera Cyn. Madera Cyn., Bog Spring Stray Horse Camp, White Mts. E. Fork of Black R., ca.10 mi. S c Canelo vii-28-1958; vi S Fork Campground, Coronado N Chiricahua Mts., Cave Ck. Cyn. South Fork of Cave Creek Cave Ck. Cn., Herb Martyr Dam, Sunny Flat Cp., Cave Cr. Cyn., C Idlewilde Camp, Chiricahua Mts. Onion Saddle, Chiricahua Mts. (3		viii-2-1961; viii-6-1961; viii-14-1962 (2); viii-15-1959; viii-18-1961; viii-24-1062; viii-28-1962; ix-4-1962 D.J.&J.N.Knull(8); W.E.&C.A.Triplehorn		viii-3-1988 5080'	s. vii-1-1937 D.Meadows	E. Fork of Black R., ca. 10 mi. S of Big L. vii-30-31-1993 UV light W.B. Warner	vii-28-1958; viii-12-1955 (2); viii-15-1956 at light (2) G.D.Butler (3); Morley	lo Nat. For.viii-9-1972	m. vii-30-1988(2); viii-5-1986(2) 5000'		5400'(3) S.Frommer(2)	Cave Ck. Cn., Herb Martyr Dam, Chiricahua Mts., viii-10-20-1966 6000' F.G. Werner family	Sunny Flat Cp., Cave Cr. Cyn., Chiricahua Mts., ix-7-1964 at light W.Turner	Mts. viii-9-1993 A.V.Evans	Onion Saddle, Chiricahua Mts. (3156/10916) vii-18-19-1983 B&S(PineOakWd)2320 m E.L.&K.W.Sleeper	
		iiricahua M.	adera Cyn.	adera Cyn., Bog Spring	Stray Horse Camp, White Mts.	Fork of Black R., ca. 10 mi. S of Big	melo vii-28-1958; viii-12	S Fork Campground, Coronado Nat. For.viii-9-1972	Chiricahua Mts., Cave Ck. Cyn.	uth Fork of Cave Creek		we Ck. Cn., Herb Martyr Dam, Chir	nny Flat Cp., Cave Cr. Cyn., Chiric	lewilde Camp, Chiricahua Mts.	nion Saddle, Chiricahua Mts. (3156/	Outon Coddle Ohimbohno Mts
	9 no data1 AZ	9 AZ	1 AZ	1 AZ	6 AZ	3 AZ	4 AZ	2 AZ	2 AZ Cochise Co.	5 AZ		1 AZ Cochise Co.	1 AZ	1 AZ	1 AZ Cochise Co.	

																											65; iii-		
Collectors		967(10); viii -22-1967 6400'(2) R.G.Beard(2); G.L.Godfrey(10)	D.J.Culver	P.Jump	C.D.&G.F.MacNeill	R.G.Beard	C.D.&G.F.MacNeill	1; viii-4-1973; viii-13-1972; light 4700° various		Cooper	viii-17-1972		E.G.Linsley(2)	D.Carlson	E.G.Linsley	5-1965; vii-29-1965;	M.A.Cazier (et al)(10); W.Rosenberg	R.Turnbow	R.Coville	Cazier family	C.W.Melton	5400'(3) K.&M.Cazier(3)	viii-28-1964(4)	5000'(8) L.D.Anderson	2-1975(4); viii-13-1975(5); 5400?(18) M.A. Cazier(18)	rii-22-1979(2):	7(7); vii-24-1961; vii-28-1959(2); viii-1971; viii-2-1961(4); viii-4-1961(4); viii-4-1959(4); viii-5-1965; viii-7-1961; viii-14-1959(7); viii-14-1971; viii-15-1961; viii-15-1973; viii-15-1971; viii-15-1980; viii-8-1977(2); viii-18-1977(2); viii-19-1973; viii-19-1973; viii-19-1973; viii-18-1974(2); viii-18-1974(2); viii-18-1974(2); viii-19-1974(2); viii-18-1974(2); viii-18-1974(2); viii-19-1974(2); viii-19-1974(2); viii-18-1974(2); viii-18-1974(2); viii-18-1974(2); viii-18-1974(2); viii-18-1974(2); viii-19-1974(2); viii-19-1974(2); viii-18-1974(2); viii-18-1974(various	
		967(10 6400'(6940,	6800	6950,		-4-197 t. UV	4778,	4000-4700	1972;	5000				5; vii-2	M.A.C		4800,	5400,		5400'(1964;	5000'(2-197: 5400?($9(2)$: $\sqrt{2}$); viii-15- 3(2): v	(3)	BL 590 m
Misc. Data		viii -3-1967; viii -19-19 UV light(12)				967 UV light		3(29); viii-1-1980; viii): viii-28-1964 at ligh	2	UV light 4000	viii-3-1965; viii-3-1972 (4); viii-4-1972; viii-10-1972; viii-17-1972	<u> </u>	iii-29-30-1971			i-18-1965; vii-20-1965	at light(11)	blacklight		at light	blacklight	vii-4-8-1981; vii-9-12-1981; vii-17-24-1981 UVBL(3)	viii-16-1964; viii-22-1964(2); viii-25-1964; viii-28-1964(4)	at light(8)	5(2); vin-3-1975(2); vin-7-1975; vin-1 viii-15-1975(3) TIVBI (18)	(2-1969(2); vii-17-197	ii-1971; viii-2-1961(4) i-1971; viii-15-1961; v i-19-1980: viii-21-197	UV light(5); at light 5300′(2); 5400′(3)	i-15-1971 83 BL, (PineFirFst) 2
Date		Chiricahua Mts.,	viii-1-1967	viii-12-1976	viii-23-1952	iua Mts., viii-26-19	s. xi-1-1951	(2); vii-28-ix-3-197.		viii-21-1978	965; viii-3-1972 (4		viii-1-3-1972; viii-29-30-1971	viii-16-1971	viii-12-1971	65;vii-13-1965; vi	65	viii-16-1973	viii-2-3-1973	viii-16-1973	viii-27-1979	9-12-1981; vii-17-;	viii-16-1964; vi		975(2); v111-3-1975 viii-15-1975(3)	i. SW Portal : vii-	vii-28-1959(2); vi 14-1959(7); viii-14 viii-19-1973: vii	UV light(5); at	viii-4-1972; viii-15-1971 0917) vii-17-18-1983 BL, (
Locality	Orizabus clunalis (LeConte), continued	Onion Saddle Rd. @ E Turkey Creek, Chiricahua Mts., viii -3-1967; viii -19-1967(10); viii -22-1967 UV light(12)	3 mi. SW Paradise (Chiricahua Mts.)	Pinery Cyn., Chiricahua Mts.	Pinery Cyn., Chiricahua Mts.	Pinery Canyon Forest Camp, Chiricahua Mts., viii-26-1967 UV light	Mouth of Pinery Cyn., Chiricahua Mts. xi-1-1951	Portal vii-1968; vii-28-viii-6-1966(2); vii-28-ix-3-1973(29); viii-1-1980; viii-4-1971; viii-4-1973; viii-13-1972; viii-15-1971; viii-16-1965; viii-22-1958; viii-26-1969(2); viii-28-1964 at light, UV light 4700° various	Portal & vic.	nr. Portal	Cave Creek Ranch viii-3-19		Portal, Cave Creek Ranch	0.5 mi. W Portal	1 mi. S Portal, Cave Creek Ranch	1 mi. S Portal vi-26-1965; vii-10-1965; vii-13-1965; vii-18-1965; vii-20-1965; vii-25-1965; vii-29-1965;	viii-4-1965; viii-8-1965(3); viii-31-1965	2 mi. SW Portal	2 mi. SW Portal, Stewart Camp	4 mi. SW Portal	4 mi. W Portal, Sunny Flat	4.5 mi. SW Portal vii-4-8-1981; vii-9	5 mi. W Portal		5 mi. SW Portal viii-1-1975; viii-2-1975(2); viii-3-1975(2); viii-7-1975; viii-12-1975(4); viii-13-1975(3); viii-14-1975(3)	Southwestern Res. Sta.(=SWRS). 5 mi. SW Portal: vii-12-1969(2): vii-17-1979(2): vii-22-1979(2):	vii-23-1963; vii-24-1963; vii-24-1960(7); vii-24-1961; vii-28-1959(2); viii-1971; viii-2-1961(4); viii-4-1961(4); viii-4-1959(4); viii-5-1965; viii-6-1965; viii-1961; viii-1962; viii-1966; viii-1966		3.2 mi. E. SWRS viii-4-1972; viii-15-1971 BL Rustler Park, Chiricahua Mts.(3154/10917) vii-17-18-1983 BL, (PineFirFst) 2590 m
No. State County	clunalis (1	12 AZ Cochise Co.	Cochise Co.	Cochise Co.	Cochise Co.	Cochise Co.	Cochise Co.	Cochise Co.	Cochise Co.	Cochise Co.	Cochise Co.		Cochise Co.	Cochise Co.	Cochise Co.	Cochise Co.		Cochise Co.	Cochise Co.	Cochise Co.	Cochise Co.	Cochise Co.	Cochise Co.		Cochise Co.	Cochise Co.	vii-23-1963; v viii-6-1958; v 17-1958: viii-		Cochise Co. Cochise Co.
Stat	abus	ΑZ	AZ	AZ	AZ	AZ	AZ	AZ	AZ	AZ	AZ		ΑZ	ΑZ	AZ	AZ		AZ	AZ	AZ	AZ	AZ	AZ		AZ	A7.			AZ AZ
No.	Oriz	12	_	_		3	_	42	-	3	∞		7	7		12		-	-	-	2	3	∞	•	_	09			2 %

																										(6);	'4(9); 	- -					
Collectors		at light(4) 8500′(2) var.	Jm E.L.&K.W.Sleeper	C.B.&J.E.Barr	Pendleton&Ziff	6400' R.G.Beard	P.K.Lago	D.Colby	e W.Nutting, F.Werner	UV light W.B.Warner, F.Skillman	nt R.R.Snelling	J.Doyen		R.L.Langston	no date(2); vii(2); viii-ix-1905; viii-1-1927(11); viii-19-1950 (5); viii-10-	various	various	vii-14-1976		R.W.Duff	Y.F.Hsu, M.Prentice & J.Powell		M.Hetz, Waring	1974(5); vii-5-1974;	-11-1974(4); vii-12-1974; vii-13	(11); vii-18-1974(2); vii-19-1980	974(11); vii-27-1974; vii-27-197	0-19/4(2); vii-30-1984(2); vii-30-19/4; viii-3-19/4(2); viii-3-19/4; viii-4-1984; viii-5-19/2; viii viii-8-1993(2); viii-10-11-1982; viii-11-1974; viii-15-1974; viii-18-19-1987(8); viii-24-1965	various	ca.6000' W.B.Warner	W.B.Warner		
Misc. Data		vii-27-1972; viii-2-1973(2) a	OkStrmsd	987 MV/BL C.B.&		UV light, pine-oak		BL	at light, oak-juniper zone W.Nutting, F.Werner		iii-11-1969 at light	bl. lite trap			;); viii-ix-1905; viii-1-1927(vii-5-1981; viii-18-1982; ix-2-1984(7)	viii-15-1949(2); viii-20-1985; viii-20-1987; vii-14-1976	various		blacklight, 6000' Y.F.Hs		vii-19-1980(2)	t-1974(3); vii-4-1974; vii-5-	-9-1974; vii-10-1974(2); vii); vii-17-1974; vii-17-1974(74(2); vii-24-1985; vii-26-1	/4; v111-3-19/4(2); v111-3-19 -11-1974: viii-15-1974: viii-	[IV light(4)		N		
Date		2(5); vii-20-1972; v		ado NF, viii-8-9-19	viii-25-1967	viii-13-1967	vii-22-1985	vii-26-1982	viii-2-1948	lemarch Cyn., viii-	vii-1-1984(2); viii-11-1969	viii-15-16-1972		viii-24-1950	no date(2); vii(2		vii-5-1981; viii-	viii-15-1949(2);		viii-3-1989	viii-3-1989	viii-20-1969	vii-15-1980(2); vii-19-1980(2)	7); vii-2-1974; vii-2); vii-8-1974(2); vii	4(3); vii-16-1974(5	.1974(2); vii-23-19	.1984(2); v11-30-19 ii-10-11-1982: viii	п-10-11-1702, чш	vii-28-1989	vii-19-1987	• p	viii viii-9-1969
Locality	Orizabus clunalis (LeConte), continued	Rustler Park, Chiricahua Mts vii-1972(5); vii-20-1972; vii-27-1972; viii-2-1973(2) at light(4) 8500'(2) var.	Rucker Forest Cmp., Chiricahua Mts.	Stewart Cgd., Chiricahua Mts., Coronado NF, viii-8-9-1987 MV/BL	E Turkey Creek, Chiricahua Mts.	E. Turkey Creek, Chiricahua Mts.	Cochise Stronghold	Cochise Stronghold, Dragoon Mts.	Dragoon Mts., Cochise Stronghold	~1 mi.NE FR45, Dragoon Mts., Middlemarch Cyn., viii-2-1997	Coronado Nat'l Memorial HDQS	Guadalupe Cyn., 29 mi. E Douglas	Ft. Huachuca	Huachuca Cyn.	Huachuca Mts.	1953; vii-18-1936; ix-1-1927(2); ix-3-1959	Ash Cyn. [Huachuca Mts.]	Carr Can., Huachuca Mts.	5200'(2); 7400'	lower Carr Cyn. [Huachuca Mts.]	Copper Cyn., Huachuca Mts.	Garden Cyn., Huachuca Mts.	Ida Cn., Huachuca Mts.	Miller Cn., Huachuca Mts., vii-1974(7); vii-2-1974; vii-4-1974(3); vii-4-1974; vii-5-1974(5); vii-5-1974;	vii-6-1974; vii-7-1974(4); vii-7-1974(4); vii-8-1974(2); vii-8-1974(2); vii-9-1974; vii-10-1974(2); vii-11-1974(4); vii-12-1974; vii-13-	1974(4); vii-13-1974(22); vii-14-1974(26); vii-15-1974(3); vii-16-1974(5); vii-17-1974; vii-17-1974(11); vii-18-1974(2); vii-19-1980(6);	vii-20-1974(6); vii-21-1974(2); vii-22-1974(4); vii-23-1974(2); vii-23-1974(2); vii-24-1985; vii-26-1974(11); vii-27-1974; vii-27-1974(9);	vn-29-19/4(2); vn-29-19/4(2); vn-30-19/4(2); vn-30-1984(2); vn-30-19/4; vn-3-19/4(2); vn-3-19/4; vn-4-1984; vn-5-19/2; vn-6- 1972: viii-6-1974(2); viii-6-1974(2); viii-8-1993(2); viii-10-11-1982: viii-11-1974: viii-18-19-19-1987(8); viii-24-1965		Miller Cyn., Huachuca Mts.	Miller Cyn. (mid cyn. nr. ruins)	Palmerlee Dotacely, foigh	r annen y Jaic J Parker Cyn., Huachuca Mts.
No. State County	is clunalis (I		_	Cochise Co.	Cochise Co.	Cochise Co.	Cochise Co.	Cochise Co.	Cochise Co.	Cochise Co.	Cochise Co.		Cochise Co.	Cochise Co.	Cochise Co.	53; vii-18-1936;	Cochise Co.	Cochise Co.	at light(2)	Cochise Co.	Cochise Co.	Cochise Co.	Cochise Co.		vii-6-1974; vii	1974(4); vii-13	vii-20-1974(6)	v11-29-19/4(2)	1772, 1111-0-17	_		Cochise Co.	
No. Sta	Orizabu	9 AZ	1 AZ	1 AZ	5 AZ	1 AZ	1 AZ	4 AZ	2 AZ	2 AZ	3 AZ	3 AZ	2 AZ	2 AZ	26 AZ	19.	9 AZ	5 AZ		3 AZ	1 AZ	1 AZ	4 AZ	190 AZ						2 AZ	4 AZ	1 AZ	1 AZ

Data Collectors		75; vii-18-1989 various	74(23); vii-11-1955; viii-1973(2);	15 Watt blacklight various	G.D.Butler	T.Hibbitts	15 Watt black light L.M.Martin	6234' D.C.Darling	Volney, Douglas	Olson, Ballowitz; M.Hetz	R.Dunn	2) Duncan, Parker (4)			Parker & Duncan	D.Ahart(2)	D.K.Duncan & Parker	W.B.Warner	12); vii-28-29-1986(2);	W.B.Warner(47); L.R.Gillogly(3)	D.Carlson	at light W.B. Warner; D.Ahart	C.B.&J.E.Barr	Butler, Noon	It. F.G.Werner; G.D.Butler	iper zone, 5440 ft. W.Nutting, F. Werner	C.A.Olson	at lights, pine zone-mesophytic creek, 5140' W Nutting F Werner	4400' D.S.Chandler))			W.Turner	
Date Misc. Data		viii-10-1975(12); viii-22-197	te(4); vii-28-1959(13); vii-197		viii-27-1953	viii-20-1993	vii-17-1958 15 Watt 1	viii-31-1981	ix-10-1930	vii-11-1979; viii-4-1979	vii-20-1970	3; viii-23-1956 at light (2)	viii-1969(2); viii-12-1960(2); ix-1976	vii-31-1965	vi-1930	viii-23-1977; viii-28-1976	no date (2) ; viii (4)	vii-24-1986 at light	, 21 mi.S Young, Sierra Ancha Mts. vii-23-24-1986(42); vii-28-29-1986(2);	UV(42); at light(2)	ix-1-1972	viii-23-1977; viii-24-1989	s.viii-16-1987 MV/BL	viii-9-1955	vii-28-1954; viii-1-1957	viii-4-1948 at light, oak-juniper zone, 5440 ft.	vii-4-1981	vii-20-22-1948 at lights,	vii-29-1973	ar Cn., vii-14-1961 UV lt. trap		viii-14	ix-3-1964 at light	
Locality	Orizabus clunalis (LeConte), continued	Park. Cyn. Lake, S side Huachuca Mts viii-10-1975(12); viii-22-1975; vii-18-1989	Ramsey Canyon, Huachuca Mts. no date(4); vii-28-1959(13); vii-1974(23); vii-11-1955; viii-1973(2);	viii-1-1955(2); viii-6; ix-5-1953(2); ix-5; ix-6-1959	Reef, Huachuca Mts.	upper Sunnyside Cyn., Huachuca Mts.	Sunnyside, W side Huachuca Mts.	Sunnyside	Sonoita	French Joe Cyn., Whetstone Mts.		Globe vii-16-1953; viii-8-1953; viii-23-1956	Payson	Payson, Bear Flat	base of Pinal Mts.	Rye	Sierra Ancha Mts.	Parker Cyn., Sierra Ancha Mts.	Workmen Cyn., 21 mi.S Young, Sierra	viii-16-17-1991(3); viii-20-1947(3)	Six Shooter Cyn. [=near Globe]	Star Valley	Gila/Graham Co., San Carlos R., San Carlos Indian Res.viii-16-1987	Marijilda Cn., Graham Mts.	Noon Cr., Mt. Graham	Stockton Pass, Pinaleno Mts.	E. Fork of Black R.	4 mi. n of Whiteriver, White Mts.	Sta Catalina Mts Molino Basin		Ict Devil's Cyn. & US Hwy. 60	Pennersauce Cvn Santa Catalina Mts.	Green Vv. 19 mi. S Tucson	J. J
No. State County	clunalis (L.	Cochise Co.	Cochise Co.	viii-1-1955(2)	Cochise Co.	Cochise Co.	Cochise Co.	Cochise Co.	Cochise Co.	Cochise Co.	Coconino Co.	Gila Co.	Gila Co.	Gila Co.	Gila Co.	Gila Co.	Gila Co.	Gila Co.	Gila Co.	viii-16-17-195	Gila Co.	Gila Co.	Gila/Graham	Graham Co.	Graham Co.	Graham Co.	Greenlee Co.	Navajo Co.	Pima Co	Pima co	Pinal Co.	Pinal Co.	Pima Co	1 IIII ()
No. Stai	Orizabus	14 AZ	50 AZ		1 AZ	1 AZ	1 AZ	2 AZ	1 AZ	2 AZ	1 AZ	4 AZ		2 AZ		2 AZ	6 AZ	1 AZ	50 AZ		2 AZ	2 AZ	2 AZ		2 AZ		2 AZ	1 AZ	1 A7	1 AZ	2 AZ	2 AZ	1 AZ]

Collectors		J.Cope	D.B.Thomas	R.Townsend	F.Werner, W.L.Nutting	R.H.Beamer	A.V.Evans	L.M.Martin; J.G.Franclemont	F.Werner	W.Turner	various	A.V.Evans				F.H.Snow(5)	R.Lenczy			R.L.Berry	W.E.&C.A.Triplehorn	M.L.Linell(2); F.H.Snow(8)	B.Kondratieff,R.Durfee	H.&C.Edwards	R.T.Hoskins	R.Turnbow	3600'(2) various	P.M.Jump	P.J.Spangler	_		, H.E.Evans	, S.&J.Peck	R.Martin	03(2); 9000'(2); various
Misc. Data					UV It. trap			13-1959		at light	at light(4)	at light						.26-1931(2)				4(3); ix; ix-16-1908	blacklight			blacklight			blacklight	,0069		4000,	,0008		1940; vii-3-1917; viii-4-19
Date		s.] iv-vii-1980	vii-10-1981	ix-5-1961	viii-30-1962	viii-4-1927	viii-11-1993	viii-24-1949; ix-13-1959	SW sl. Huachuca Mts. viii-12-13-1968	ix-5-1964	vii-28-1963(3); viii-11-1975; viii-11-1987	1 viii-11-1993		viii-9-1971			vii-1963	vii-28-1931; viii-26-1931(2)		vii-8-1972	viii-19-1962	date(2); viii(3); viii-1894(7); viii-28-1894(3); ix; ix-16-1908	NF vii-24-1994		iv-1961	viii-18-1969	vii-20-1936(2); vii-21-1936; vii-27-1975(2) at lights	vii-9-1973	· City vii-9-1963	viii-1-1977	vii-28-1938	ix-11-12-1959	viii-15-1975	vii-8-1936	ate; vi-11-1902; vi-27-1
Locality	Orizabus clunalis (LeConte), continued	lower Madera Cyn. [Santa Rita Mts.]	Peppersauce Cyn.	Sabino Canyon	8 mi. N Vail	Co.	Santa Cruz Co. Duquesne	Santa Cruz Co. Madera Canyon, Santa Rita Mts.	Santa Cruz Co. Parker Cn. Lake, SW sl. Huachuca	Santa Cruz Co. Patagonia		ianta Cruz Co. jct. Sycamore Cyn. & USFS Rd. 61	. Prescott	. Yarnell			Sierra Blanca Mt.	Jemex [=Jemez?] Springs	Jemez Sp.	1 mi. S. Ruidoso	White Sands	Albuquerque no	Taylor Cr., below Wall Lake, Gila NF	Carlsbad	Carlsbad Cav. N. Pk., Carlsbad	l Cany	White City vii-20-1936(2);	Cherry Cr. Camp	Cherry Creek Rec. Area, nr. Silver City vii-9-1963	Iron Creek C. G.	Silver City	Rodeo	Sierra Blanca NW of Ruidoso	Deming	Cloudcroft, Sacramento Mts. no date; vi-11-1902; vi-27-1940; vii-3-1917; viii-4-1903(2); 9000'(2); various
No. State County	s clunalis (Pima Co.	Pima Co.	Pima Co.	Pima Co.	Santa Cruz Co.	Santa Cruz	Santa Cruz	Santa Cruz	Santa Cruz	Santa Cruz Co. Sonoita	<i>(</i>)	Yavapai Co.	Yavapai Co.		_	_	_	_	_	_	I Bernalillo Co.	I Catron Co.	I Eddy Co.	Eddy Co.	I Eddy Co.	I Eddy Co.	Grant Co.	Grant Co.	Grant Co.	Grant Co.	I Hidalgo Co.	Lincoln Co.	Luna Co.	Otero Co.
No. Sta	Orizabu	1 AZ	1 AZ	1 AZ	1 AZ	1 AZ	1 AZ	2 AZ	1 AZ	l AZ	5 AZ	1 AZ	1 AZ	1 AZ	1 CO	10 NM	1 NM	3 NM	MN 6	16 NM	1 NM	17 NM	NN -	1 NM	1 NM	N N N	S NM	2 NM	46 NM	N N N	N N N	2 NM	1 NM	N N N	WN 9

_																																		
Collectors		B.C.Ratcliffe	M.S.Hunter	W.B.Warner	C.B.Barr	L.A.Carruth	P.K.Lago	00'(1)			Snow	Morris & Sites	R.C.Biggam	J.E.Wappes	J.Huether	J.E.Wappes	W.Benedict	W.Rubink	J.M.Linsley(7)		C.T.Reed	W.F.Chamberlain	W.Benedict	W.F.Chamberlain	R.H.Reid	W.E.&C.A.Triplehorn	J.R.Green(4)	M.E.Rice	W.E.&C.A.Triplehorn(2)	East, Kovarik, Haack	S.J.Hanselmann	D.Sundberg(2); C.A.&L.S.Triplehorn	R.G.Beard	E.V.Gage; East,Kovarik,Haack
-								6400'(2); 7000'(1)			,000																3) 6000,		at light(2)			D.Sundb	5830,	
Misc. Data		under log										Hg light							-13-1962(6)								1926 streetlights(vii-17-20-1972(2); vii-31-1975(2) at light(2)			ix-19-1993(2)	at UV light	F-1986
Date		vi-26-1962	ix-13-1994			vii-29-31-1959	vii-13-1985	23(2); viii-30-1927	1898	viii-20-1973	viii-1880	vii-18-1987	viii-3-1968	viii-14-1996	viii-17-19-1994	viii-13-14-1996	vii-22-1933	o viii-5-14-1976	vii-11-1959; viii-13-1962(6)		461)	viii-16-1977	vii-12-16-1928	vii-13-1975	x-16-1953	viii-3-1962	-1974(2); viii-20-	vii-30-1984	vii-17-20-1972(2	viii-31-ix-2-1986	c vii-22-1985	viii-19-20-1991; ix-19-1993(2)	P vii-21-1967	ix-1-1985; ix-3-4-1986 ix-9-1985
Locality	LeConte), continued	Mayhill	Tucumcari	37 mi. E of Tucumcari	Rio Arriba Co. Echo Ampitheater, Carson Nat'l Forest	Rio Arriba Co. Ghost Ranch	Cochiti Cyn., 8 mi. N Cochiti Lake	Jemez Springs vii-12-1923; vii-24-1923(2); viii-30-1927; ix-10-1927)	Pojoaque	S. Fe Canon	Iron Crk. Camp	9.5 mi. N Truth or Cons.	I-35 Lajoya Rest Area	Rt. 25, mile marker 167 rest stop	22 mi. E San Antonio, Sandhills	Socorro	La Joya Wildlife Pres., 20 mi. N Socorro viii-5-14-1976	Ojo Caliente	Cedar Lake	Kingsville (Cornell Univ. Lot 912, sub 461)	Palo Duro Canyon	Pine Springs	Toyahvale	NM-TX state line on Hwy. 62 & 180	Chisos Mtns.	Alpine vii-5-1976; vii-18-1976; vii-24-1974(2); viii-20-1926 streetlights(3) 6000°	Big Bend N.P.	Big Bend Nat. Park, Chisos Basin	Chisos Mtns., Big Bend Natl Park	"The Basin" in Big Bend National Park vii-22-1985	Basin Cpgrd, Big Bend NP	Panther Pass, Chisos Mts., Big Bend NP vii-21-1967	-
No. State County	Orizabus clunalis (L	Otero Co.	Quay Co.	Quay Co.	Rio Arriba Co	Rio Arriba Co	Sandoval Co.	Sandoval Co.	San Miguel Co. Las Vegas	Santa Fe Co.	Santa Fe Co.	Sierra Co.	Sierra Co.	Socorro Co.	Socorro Co.	Socorro Co.	Socorro Co.	Socorro Co.	Taos Co.								Brewster Co.	Brewster Co.	Brewster Co.	Brewster Co.	Brewster Co.	Brewster Co.	Brewster Co.	Culberson Co. Culberson Co.
o. Stat	rizabus	1 NM	2 NM	S NM	1 NM	I NM	3 NM	5 NM	1 NM	1 NM	2 NM	1 NM	1 NM	2 NM	5 NM	1 NM	NM NM	I NM	7 NM	1 TX	2 TX	1 TX	1 TX	2 TX	1 TX	2 TX	5 TX	1 TX	4 TX	2 TX	2 TX	3 TX	1 TX	2 TX 2 TX
Ž	0																																	

Collectors		C.B.Barr	T.Hibbitts	J.Hutchings	Wickham; J.Hafernik	E.V.Gage	J.Welch, B.Kondratieff	D.J.&J.N.Knull	-1940 various	S.J.Hanselmann	.G.Marqua(4)	vii-26-1976; vii-		D.P.Levin	J.Huether	J.R.&M.B.Wolfe	B.A.Tilden	C.E.Rogers	C.B.Barr	Board&Hafernik(2)	P.J.Spangler	J.Liebherr
Misc. Data C		at lights C	Ţ	white light J.		at light E.		vii-4-1953(4); vii-6-1953(4); vii-12-1950(5) D	no date (23); viii-1-1928(4); viii-11-1962(2); ix-2-1940 various	S	viii-6-1993; viii-16-1993; ix-2-1992; ix-10-1993, 5800'(4) D.G.Marqua(4)	1976; vii-14-1956; vii-20-1974; v	(3); at light various	Q	I	lights J.	B		O	blacklight(2)	blacklight P.	at light J.
Date		rings Cgd. viii-3-4-1987	Van Horn viii-2-1989	vii-28-1985	no date(2); vii-26-1958	viii-13-1983	llupe Mt. NP, Rt. 62/180, iii	vii-4-1953(4); vi	no date (23); viii	viii-22-1982	iii-6-1993; viii-16-1993; ix-	973; vii-2-3-1966(2); vii-6-	under street light at night(3); at light	ix-21-1971	vii-19-22-1995	vii-12-14-1994	vi-27-1967	vii-24-viii-13-1976 ex light trap	viii-10-1978	viii-17-1969; viii-18-1969	vii-7-1963	viii-11-1979
No. State County Locality	Orizabus clunalis (LeConte), continued	Culberson Co. Guadalupe Nat'l Pk., Pine Springs Cgd. viii-3-4-1987	Culberson Co. Oasis Truck Stop, 18 mi. E of Van Horn viii-2-1989	Culberson Co. Van Horn	El Paso Co. El Paso	Hudspeth Co. Salt Falt	Hudspeth Co. sand dunes 20 mi. E of Guadalupe Mt. NP, Rt. 62/180, iii-10-1990 [col. dead]	Jeff Davis Co.	Jeff Davis Co. Davis Mts.	Jeff Davis Co. Davis Mtns. State Park	Jeff Davis Co. Davis Mtns. Resort		28-viii-2-1966; viii-2-1964(2); ix-1-1928(2)	Jeff Davis Co. 2 mi. W. Fort Davis	Jeff Davis Co. vic. Davis Mts.	Jeff Davis Co. Indian Lodge	Jeff Davis Co. Limpia Cyn.	Potter Co. Bushland	Randall Co. Palo Duro Canyon St. Pk.	Reeves Co. Balmorhea	Reeves Co. Balmorhea State Park	Reeves Co. Lk. Balmorhea S.P.
No. State	Orizabus	1 TX		1 TX	3 TX	2 TX	1 TX	13 TX	30 TX	1 TX	1 TX	13 TX	28-vi			1 TX	1 TX	5 TX	1 TX	2 TX	XT 67	2 TX

Specimens reviewed from collections of: ASUT, CBBC, CSUC, CSWC, CUIC, DACC, DCCC, DGMC, EMEC, HAHC, JHUC, JSHC, LACM, MCZC, MTEC, OSUC, RACC, SEMC, TAMU, UAIC, UCRC, USNM, WBWC

Orizabus ligyroides Horn

	A.E.Michelbacher	0-1945; viii-2-1941(4);	various	G.D.Butler	R.E.Acciavatti	W.B.Warner	G.C.Batista
		1945; vii-29			4200,		
		941(2); vii-27-1	at light(4)		at window	at light	blacklight
	vii-22-1969	15 AZ Cochise Co. Benson vi-21-1941; vii-10-1945; vii-16-1947(2); vii-24-1941(2); vii-27-1945; vii-29-1945; viii-2-1941(4);		vi-21-1958	viii-15-1972	ronado Nat. Mem. (2 mi.E.HDQS) vii-18-1987 at light	viii-7-1968
	Warren	Benson vi-21-1941;	iii-10-1945; viii-16-1977	Canelo	Cochise	Entr. to Co	3 mi. E Douglas
ata		Cochise Co.	viii-10-1945;	Cochise Co. Canelo	Cochise Co.	Cochise Co.	AZ Cochise Co.
o no data	AZ	AZ		AZ	ΑZ	ΑZ	ΑZ
0	4	15		_		7	7

															i-3-1974	McCabe(5)				-24-	.Knull(9)					-10-	-1964(3);	6-1966;	30-1975;	iii-2-1965;); viii-6- 1(34): viii-	964(10);	iii-17-
Collectors		D.J.Culver	S.Nittmann	L.D.Anderson	R.E.Frisbie	4200'R.G.Beard		iii-2-1969; viii-8-1983;	4300' C.A.Olson & various	D.K.Duncan	6) various	1985; vii-29-1985;	R.S.Wielgus(9)	74; vii-14-1974;	; vii-30-1974; viii-2-1974; viii	E.R.Hoebeke(19); T.L.McCabe(5)	L.D.Anderson	S.Fitzgerald, et al	E.L.& K.W.Sleeper	vii-14-1961(2); vii-14-1968; vii-23-1959; vii-31-1965; viii-7-1957; viii-24-	A.Strawn(4); D.J.&J.N.Knull(9)	vii-23-1978(4); vii-24-26-1976; vii-30-1988; viii-4-1986(2); 5000'(3)		A.V.Evans	5000' F.Werner, W.Nutting	vii-6-1968; vii-7-1967(5); vii	5(4); vii-17-1964(18); vii-19.	vii-21-1981; vii-22-1966; vii-22-1976(3); vii-23-1964(2); vii-24-1964(4); vii-26-1964(3); vii-26-1966;	964(3); vii-30-1965(15); vii-	973; viii-2; viii-2-1964(6); v	viii-5-19/2(3); viii-5-19/4(3): viii-7-1965(11): viii-7-197	4(14); viii-11-1965; viii-12-1	; viii-14-1964; viii-14-1972(3); viii-15-1964; viii-15-1968(3); viii-15-1971; viii-16-1964(10); viii-17-
Misc. Data		blacklight			blacklight	7n., viii-1-1967, UV light,		vii-1-1976; vii-24-1085; vii-28-1982(2); viii-2-1969; viii-8-1983;	BL(4) 4300		viii-3-1984(7); viii-18-1982(2);ix-2-1984(6)	1981; vii-21-1981; vii-28-	U.V.light(9)); vii-5-1974(4); vii-7-197	vii-27-1974; vii-29-1974;	5000′(24)	at light		1076 m (PinJnpOak)	vii-14-1968; vii-23-1959;		vii-24-26-1976; vii-30-198	UV light 5400'		at light 5000	33); vii-8-viii-6-1966(2); ¹	ii-16-1964(4); vii-16-196); vii-23-1964(2); vii-24-1); vii-29-1975(2); vii-30-1	; viii-1-1975(7); viii-1-3-1	4-1968(3); v4-19/3; 6-1983(11): v.iii-7-1964(3	i-10-1973(2); viii-11-196	964; viii-15-1968(3); viii-
Date		viii-3-1967	vii-16-1978	viii-3-1967	viii-6-1967	y into Guadalupe Cy	vii-31-1950	vii-1-1976; vii-2		vii	viii-3-1984(7); v	ueblo del Sol, vii-8-	ix-5-1987	3-1974; vii-4-1974(3	974(3); vii-25-1974;		viii-18-1966	vii-27-1993	vii-9-10-1983	vii-14-1961(2); v	,		ts. viii-21-1965	viii-9-1993	vii-22-1949	9-1964(2); vii-1972(;	2); vii-14-1964(4); v	1966; vii-22-1976(3)	55(2); vii-29-1966(7)	-1-1965; viii-1-1971;	/); viii-4-1964(2); vi 5): viii-6-1973: viii-	, viii-10-1964(2); viii	4-1972(3); viii-15-1
Locality	Orizabus ligyroides Horn, continued	7 mi. E Douglas	8 mi. W Douglas	10 mi. E Douglas	14 mi. NE Douglas	32 mi. E Douglas, 0.4 mi. NE of entry into Guadalupe Cyn., viii-1-1967, UV light, 4200'R.G.Beard	Fort Huachuca	Guadalupe Cyn., Peloncillo Mts.	viii-24-1978(4); viii-26-1967(2)	Huachuca Mts.	Ash Ca yon [Huachuca Mts.]	Huachuca Mts., 5131 Bannock St., Pueblo del Sol, vii-8-1981; vii-21-1981; vii-28-1985; vii-29-1985;	vii-30-1982; viii-3-1985; viii-4-1982; viii-26-1982; ix-5-1987	Miller Canyon, Huachuca Mts. vii-3-1974; vii-4-1974(3); vii-5-1974(4); vii-7-1974; vii-14-1974;	vii-17-1974; vii-20-1974(2); vii-22-1974(2); vii-24-1974(3); vii-25-1974; vii-27-1974; vii-29-1974; vii-30-1974; viii-2-1974; vii-3-1974;		Ramsey Canyon, Huachuca Mts.	Parker Cyn. Lk., Rd. 83	5.8 km NW Parker Cyn. Lk., 3129	Chiricahua Mts.	1962(2); ix-8-1973; ix-11-1962	Cave Creek Canyon, Chiricahua Mts.	S Fork of Cave Creek, Chiricahua Mts.	Idlewilde Camp, Chiricahua Mts.	NE sl. Chiricahua Mts.	Portal vii-1966; vii-1968(14); vii-19-1964(2); vii-1972(33); vii-8-viii-6-1966(2); vii-6-1968; vii-7-1967(5); vii-10-	1979; vii-12-1964(15); vii-13-1964(8); vii-14-1963(2); vii-14-1964(4); vii-16-1964(4); vii-16-1965(4); vii-17-1964(18); vii-19-1964(3);	vii-20-1964(3); vii-21-1964(5); vii-21-1981; vii-22-1	_	vii-31-1988; viii-1(3); viii-1-1963; viii-	viii-2-1975; viii-3-1964(6); viii-6-1965;viii-3-1970(7); viii-4-1964(2); viii-4-1968(3); viii-4-1973; viii-7-1964(6); viii-6-1965(4); viii-6-1971(5); viii-6-1971(34); viii-6-1971(34); viii-6-1971(34); viii-6-1971(34); viii-6-1971(34); viii-6-1971(34); viii-7-1971(34); viii-7-1971(34); viii-7-1971(34); viii-7-1971(34); viii-6-1971(34); viii-7-1971(34); viii-7-1971(34); viii-6-1971(34); viii-6-1971(34); viii-6-1971(34); viii-7-1971(34); viii-7-1971(34); viii-6-1971(34); viii-6-1971(34); viii-6-1971(34); viii-6-1971(34); viii-6-1971(34); viii-7-1971(34); viii-7-1971(34); viii-6-1971(34); viii-6-19	7-1993(7); viii-8-1964; viii-8-1972; viii-9-1964(10); viii-10-1964(2); viii-10-1973(2); viii-11-1964(14); viii-11-1965; viii-12-1964(10);	viii-13-1964(5); viii-13-1972(7); viii-14-1964; viii-1
No. State County	ligyroides	Cochise Co.	Cochise Co.	Cochise Co.	Cochise Co.	Cochise Co.	Cochise Co.	Cochise Co.	viii-24-1978	Cochise Co.	Cochise Co.	Cochise Co.	vii-30-1982;	Cochise Co.	vii-17-1974;		Cochise Co.	Cochise Co.	Cochise Co.	Cochise Co.	1962(2); ix-8	Cochise Co.	Cochise Co.	Cochise Co.	Cochise Co.	Cochise Co.	1979; vii-12	vii-20-1964(vii-27-1963;	vii-31-1975;	viii-2-19/5; 1963(5): viii	7-1993(7); v	viii-13-1964
No. Stat	Orizabus	3 AZ	1 AZ	2 AZ	1 AZ	3 AZ	1 AZ	12 AZ		2 AZ	15 AZ	9 AZ		24 AZ			1 AZ	1 AZ	1 AZ	13 AZ		8 AZ	1 AZ	1 AZ	1 AZ	444 AZ							

No.	Stat	No. State County	Locality	Date	Misc. Data	Collectors
Oriz	abus	s ligyroides 1964(4); viii viii-22-1965	Orizabus ligyroides Horn, continued 1964(4); viii-17-1972; viii-18-1971; viii-19-1965(32); viii-19-1977; viii-19-1979; viii-20-1964(2); v viii-22-1965; viii-24-1964; viii-24-1968; viii-26-1964(2); viii-27-1964; viii-29-1965; ix-18-1976(4) at light(254), UV light(11), white light(4), nitfall tran	; viii-19-1977; viii-19. t(2); viii-27-1964; viii (4), nitfall tran	-1979; viii-20-1964(2); viii i-29-1965; ix-18-1976(4) 4700'(165): 4778'	; viii-19-1965(32); viii-19-1977; viii-19-1979; viii-20-1964(2); viii-20-21-1974(7); viii-21-22-1972; ·1968; viii-26-1964(2); viii-27-1964; viii-29-1965; ix-18-1976(4)
23	AZ	Cochise Co. 21-1966; viii	Cochise Co. Portal (Cave Creek Ranch) viii-1-3-1972(6); viii-3-1965; viii-5-1965; viii-16-1965; viii-16-18-1971; viii-21-1966; viii-29-30-1971(2); viii-4-1972; viii-10-1972(2); viii-12-1966; viii-17-1972(2); viii-21-1966; viii-27-1972(3) at UV blacklight(14)	2(2); viii-12-1965; vii at UV blacklight(14)	iii-5-1965; viii-16-1965; v i-17-1972(2); viii-21-1966; t) 5000′(3	-1965; viii-16-18-1971; viii- 21-1966; viii-27-1972(3) 5000'(3) various
-	AZ	Cochise Co.	nr. Portal	viii-21-1978	JV light 400	Cooper
3	AZ	Cochise Co.	vic. Portal Ranger Station, Chiricahua Mts., viii-9-1966	Mts., viii-9-1966	at UV light 4950'	R.G.Beard
_	ΑZ	Cochise Co.	0.5 mi. W of Portal	viii-16-1971		D.Carlson
7	AZ	Cochise Co.	0.7 mi. W. Portal, Silver Creek Wash, Chiricahua Mts., vii-29-1967, UV light, 4870'	Chiricahua Mts., vii-2	29-1967, UV light, 4870°	R.G.Beard
174	AZ	Cochise Co.	1 mi. S Portal no date; vii-1973; vii-12-1965(2); vii-20-1965; vii-21-1965(4); vii-23-1965(10) vii-24-1965;	2-1965(2); vii-20-196	5; vii-21-1965(4); vii-23-1	965(10) vii-24-1965;
		vii-6-1965; v viii-6-1965(22	vii-23-1963; vii-26-1963(4); vii-28-1963(6); vii-29-1963(13); vii-30-1963(13); vii-31-1963(3); viii-24-1969; viii-4-1963(9); viii-3-1963; viii-6-1965(23): viii-7-1965(4): viii-10-1965(2): viii-10-1970: viii-13-1969: viii-18-1965(4): viii-19-1965(7): viii-31-1965(3): viii-31-196	5(15); vii-30-1965(13 -1970: viii-12-1969: v	s); v11-31-1965(3); v111-2-4- viii-18-1965(4): viii-19-19	965(6); vII-29-1965(15); vII-30-1965(13); vII-31-1965(3); vIII-2-4-1969; vIII-4-1965(9); vIII-5-1965; 10-1965(2): vIII-10-1970: vIII-12-1969: vIII-18-1965(4): vIII-19-1965(7): vIII-21-1965(2): vIII-21-1966:
	•	viii-23-1965(6	viii-23-1965(6);viii-28-ix-3-1973(41); viii-29-31-1969	at light(116) 480	4800′(116) J.H.&J.M.Dav	J.H.&J.M.Davidson, M.A.Cazier(116); various
_	AZ	Cochise Co.		viii-3-1977		D.C.Lightfoot
4	AZ	Cochise Co.	3.2 rd. mi. N Portal on San Simon Rd.	vii-28-1992		A.V.Evans
-	AZ	Cochise Co.	4 mi. W Portal, Chiricahua Mts.	viii-3-6-1964	5300	D.R.Davis
4	ΑZ	Cochise Co.	5 mi. W Portal	964; viii-22-1964; viii	viii-19-1964; viii-22-1964; viii-25-1964; viii-28-1964	L.D.Anderson(4)
45	AZ	Cochise Co.	Research Stati	SW Portal vii-17-197	79; vii-23-1954; vii-19-196	0; vii-24-1978(2);
	٠	vii-31-viii-2-1	vii-31-viii-2-1964; viii-1-1967(2); viii-1-1968(3); viii-3	i-1969; viii-4-1959; vi	iii-8-1967(5); viii-9-1965(5	ii-1-1968(3); viii-3-1969; viii-4-1959; viii-8-1967(5); viii-9-1965(5); viii-10-1965; viii-14-1971(2);
	-	viii-16-1973;		viii-22-1973; viii-25-	1967(3); viii-26-1973; viii-	27-1973(2); viii-28-1973; viii-29-
		1973; viii-30-	1973; viii-30-1973; viii-30-1959; viii-31-1965; ix-7-1959; ix-12-1973(2); at light(3); UV light(12)	59; ix-12-1973(2); at 1	light(3); UV light(12) 5	5300'; 5400'(4) various
7	ΑZ	Cochise Co.	Stewart Camp, Cave Crk. Cyn., Chiricahua Mts., viii-7-1990	ahua Mts., viii-7-199(D.Rubinoff
7	ΑZ	Cochise Co.	San Pedro R. nr. Hereford	viii-20-1994	20	C.A.Olson
15	ΑZ	Cochise Co.	Rio San Pedro, 0.5 mi. W of Hereford	vii-8-1974; vii-9-19	vii-8-1974; vii-9-1974(2); vii-10-1974; vii-15-1974;	.1974;
	vii-2	22-1974(2); vii	vii-22-1974(2); vii-22-1974; vii-23-1974(3); vii-27-1974(4)		T.L.Mc	T.L.McCabe(9); E.R.Hoebeke(4)
4	ΑZ	Cochise Co.	Sierra Vista vii-23-196	vii-23-1969; viii-5-1991; viii-2-1991(2)		A.E.Michelbacher; C.V.Covell Sr.(3)
2	AZ	Cochise Co.	Sierra Vista vic.	ix-2-1984		S.Ziff
14	ΑZ	Cochise Co.	Texas Canyon vii-12-14-1980(5);	vii-12-14-1980(5); viii-1972(2); viii-1978(5); viii-8-1993(2)	8(5); viii-8-1993(2)	various
3	ΑZ	Cochise Co.	Texas Cyn. L., Dragoon Mts.	vii-22-1983		Olson, Burne
7	ΑZ	Cochise Co.	18 mi. W. Wilcox (TX Cyn. at The Thing) vii-30-1988	ing) vii-30-1988		
_	ΑZ	Cochise Co.	"The Thing" gas sta. lights on I-10 in Texas Cyn. viii-251988 col. dead	Fexas Cyn. viii-251	988 col. dead	A.Zvirgzdins
3	ΑZ	Cochise Co.	3.5 rd. mi. SE of Tombstone on US 80 viii-10-1974	viii-10-1974		A.V.Evans
7	ΑZ	Cochise Co.	E side of Whetstone Mtns., 10.5 mi. n jct. AZ 82 vii-10-1993 UVBL	jct. AZ 82 vii-10-199	3 UVBL	W.B.Warner

Collectors		iii-1972(2); viii-1-	various	D.Brzoska	nt various		F.S.Truxal, L.M.Martin	-1959; viii(2);	D.K.Duncan&/or F.H.Parker(17)	S.&J.Peck	D.Ahart	D.K.Duncan; Parker&Duncan	Sumlin	D.Ahart	D.K.Duncan	D.S.Chandler	A.V.Evans			W.B.Warner(4)	n H.&A.Howden		W.Turner		' D.Richman	A.V.Evans, W.B. Warner	G.P.Bruyea	R.G.Beard	Olson, Hall		•		' Olson,Hetz	;	D.J.&J.N.Knull
Misc. Data		vii-20-1979(2); vii-24-1970(3); viii-1976; viii-1972(2); viii-1-			viii-29-1964 at light		H	957; vii-27-1956; vii-29-	at light(2) D.K.L			D.K.D	5100,			u.v.light 3500°				33; viii-30-1992	at light 1200m		at light	BL 5100'	2400	,		at UV light	NV		4600,	, Sycamore Canyon, Aramax Mine Survey, vi-29-vii-8-1981, light trap	4400-4600		
Date		vii-20-1979(2); vii-		viii-22-1979	-1964; viii-29-1963(2);	viii-24-1967	x-7-1967	7; vii-19-1957; vii-22-1	viii-8-1953	ix-15-1969	ix-9-1975	v; vi-1930	viii-5-1972	viii-28-1976	viii	viii-17-1976	viii-7-1974	vii-28-1975	v-28-1943	vii-23-1977; viii-25-1982; viii-27-1983; viii-30-1992	vii-26-1992	viii-10-1946	viii-26-1964	viii-25-1978	viii-8-1970	vii-27-1989; viii-12-1989	vii-20-1985; viii-3-	ta Mts., viii-9-1967	vii-2-1993	ection 28, 31D48-53'N	vii-ii-1976,	ramax Mine Survey, vi-	vii-26-1977	viii-1993	viii-7-1952
Locality	Orizabus ligyroides Horn, continued		1971; viii-29-1970; ix-3-1957; ix-11-1969	1.8 mi. S	. Sedona viii-20-1970(4); viii-24-28-1964; viii-29-1963(2); viii-29-1964		East Verde R., 5 mi. N. Payson	Globe vii(3); vii-1930; vii-17-1957; vii-19-1957; vii-22-1957; vii-27-1956; vii-29-1959; viii(2);	viii-4-1956; viii-10-1962; viii-11-1956; viii-1937(2); viii-8-1953	24 mi. N Globe, Jones Water Camp	Payson	base of Pinal Mts	Pioneer Pass	Rye	Sierra Ancha Mts.	Bonita Creek	Stockton Pass Cmp.	Eagle Cr. Canyon	Ehrenberg [questionable record]	Sunflower	. Sunflower, Sycamore Creek		Peach Springs	Pinyon Pines Estates, Hualapai Mts.	26 mi. E Tucson	Continental	Box Canyon, Santa Rita Mts.	mouth of Box Cyn. at bridge, Sta. Rita Mts., viii-9-1967	Sta. Rita Mts., Florida Cn.	N end Rosemont Area, Barrel Cn., Section 28, 31D48-53'N, 110D42-47'W	Anthrax Mine Inventory, 1975-1976	Sta. Rita Mts., Sycamore Canyon, A	Whetstone Mts., Nogales Springs	Santa Cruz Co. Madera Canyon	o. Nogales
No. State County	s ligyroides	AZ Cochise Co.	1; viii-29-1970	Cochise Co.	Coconino Co.	Gila Co.	Gila Co.	Gila Co.	viii-4-1956; v	Gila Co.	Gila Co.	Gila Co.	Gila Co.	Gila Co.	Gila Co.	Graham Co.	Graham Co.	Greenlee Co.	La Paz Co.	Maricopa Co.	Maricopa Co.	Maricopa Co.	Mojave Co.	Mojave Co.	Pima Co.	Pima Co.	Pima Co.	Pima Co.	Pima Co.	Pima Co.		Pima Co.	Pima Co.	Santa Cruz C	Santa Cruz Co. Nogales
No. Stai	Orizabus	12 AZ	197		8 AZ	l AZ	1 AZ	17 AZ		1 AZ	1 AZ	2 AZ	1 AZ	10 AZ	1 AZ	1 AZ	1 AZ	1 AZ	6 AZ	4 AZ	1 AZ	1 AZ	3 AZ	2 AZ	1 AZ	2 AZ	2 AZ	1 AZ	1 AZ	1 AZ		1 AZ		25 AZ	1 AZ

No.	Stati	No. State County	Locality	Date	Misc. Data	Collectors
Oriz	abus	Orizabus ligyroides Horn, c	Horn, continued			
_	ΑZ	Santa Cruz Co. Patagon	D. Patagonia Mts., Sycamore Ck.at Duquesne Rd., vii-10-20-1003	lesne Rd., vii-10-20-10	203	W.B.Warner
_	ΑZ	Santa Cruz Cc	Santa Cruz Co. W sl. Patagonia Mts.	viii-9-1956		G.D.Butler, F.G. Werner
7	ΑZ	Santa Cruz Cc	Santa Cruz Co. Peña Blanca Lake	viii-10-1976		O.Hawks
7	ΑZ	Santa Cruz Co. vic. Peñ	o. vic. Peña Blanca Lake	vii-21-1985		G.P.Bruyea
4	ΑZ	Santa Cruz Co. Sonoita		vii-28-1963(3); viii-19-1993 at lt.(3)		M.L.Noller(3); T.Hibbitts
7	ΑZ	Santa Cruz Cc	Santa Cruz Co. jct. Sycamore Cyn. & USFS Rd. 61	viii-11-1993	at light	A.V.Evans
	ΑZ	Santa Cruz Cc	Santa Cruz Co. nr. Washington Camp, 0.3 rd. mi. SW jct. USFS roads 61 & 128, viii-11-1993	jct. USFS roads 61 &	128, viii-11-1993	A.V.Evans
3	ΑZ	Yavapai Co.	Chino Valley	viii-19-1961; viii-20-1961(2	0-1961(2)	Bowlan(3)
_	ΑZ	Yavapai Co.	4 mi. N Clarkdale	vii-16-1985		A.E.Zuccaro, Jr.
_	ΑZ	Yavapai Co.	Kirkland	viii-4-1970	AZ	AZ Comm. of Ag.Survey
_	ΑZ	Yavapai Co.	Peeples Val.	viii-18-1939		F.H.Parker
6	ΑZ	Yavapai Co.	Prescott no date(4); viii-1977; viii-6-1984(2) ix-5-1965; ix-12-1969	-1984(2) ix-5-1965; ix	r-12-1969 at lights(2)) various
34	ΑZ	Yavapai Co. 1970; viii-25-	Yavapai Co. Granite Dells, 4 mi. N of Prescott viii-6-1970; viii-20-1970(7) viii-21-1970; viii-22-1970(3); vii 1970; viii-25-1970(5); viii-26-1970(5); viii-27-1970(5); viii-30-1970; ix-1-1970(2); ix-3-1970; ix-8-1970; ix-12-1970	viii-6-1970; viii-20 5); viii-30-1970; ix-1-	-1970(7) viii-21-1970; 1970(2): ix-3-1970; ix-	viii-6-1970; viii-20-1970(7) viii-21-1970; viii-22-1970(3); viii-23-viii-30-1970; ix-1-1970(2); ix-3-1970; ix-8-1970; ix-1-1970(2);
		`				L.M.Martin(34)
_	AZ	Yavapai Co.	Rimrock	vii-22-1972		B.C.Ratcliffe
7	AZ	Yavapai Co.	Wilhoit	viii-30-1982		
_	AZ	Yavapai Co.	Yarnell	viii-25-1975		D.Ahart
2	KS	Morton Co.	Rolla, Hwy. 56 roadside	vii-8-1989		J.Huether
-	N		•			
2	N		Glenwood	viii-30-1957		A.W.Vazquez
7	Σ	Eddy Co.		vii-1962		W.D.Edmonds
	N	Eddy Co.	Carlsbad Caverns, Park Hq'rs	vii-1951		
_	Σ	Eddy Co.	White City	vii-20-1936		D.L. Tiemann
7	N	Grant Co.	Silver City	vii-22-1936; viii-12-1966		R.H.Beamer; D.Jennings
_	N	Hidalgo Co.	P.O.Cyn., Peloncillo Mts.	viii-15-1968		
7	N	Hidalgo Co.	Rodeo viii-4-1967(3); viii	viii-4-1967(3); viii-6-1965; viii-6-2001 at light(6)	at light(6) 4100'	 L.D.Anderson(4)
	N	Hidalgo Co.	10-16 km N Rodeo	vii-28-1992	at light 1300m	Om H.&A.Howden
_	N	Luna Co.	Deming	viii-15		
9	N	Luna Co.	26 mi. W of Deming	viii-11-1971		Richer & Carlson
1	N	Otero Co.	24 km SW Alamogordo (rt. 82)	viii-24-1992	It.	H.&A.Howden
_	\sum_{N}	Sierra Co.	1.5 mi. N Truth or Cons.	viii-3-1968		R.C.Biggam
-	N	Socorro Co.	I-35 Lajoya Rest Area	viii-14-1996		J.E.Wappes
1	Z	Socorro Co.	22 mi. E San Antonio, Sandhills	viii-13-14-1996		J.E.Wappes

				S.Wolfe								er; J.E.Wappes		
Collectors			iii-1-15-1926;	J.R.Green(4); C.S.Wolfe			E.V.Gage		C.Wolfe	T.Hibbitts	J.R.Green	Wappes&Huether J.E. Wappes	J.Huether	T.Hibbitts
Misc. Data			vii-1-15-1926; vii-3-1976; vii-11-1974; vii-18-1976; vii-26-1976; viii-1-15-1926;	streetlights(2) 6000'							at blacklight	7ii-24-1996		
Date		vii-7-1917	i-3-1976; vii-11-1974;		viii-1-1928		ix-1-1985	ix-9-1985	viii-23-1992	viii-2-1989	vi-18-1976	vii-17-18-1996; vii-24-1996	vii-19-22-1995	vii-24-1993
No. State County Locality	Orizabus ligyroides Horn, continued	TX Valentine	TX Brewster Co. Alpine vii-1-15-1926; vi	viii-13-1986; ix-1-1926	TX Brewster Co. Davis Mts.	TX Culberson Co. Guadalupe Mtns.	TX Culberson Co. Guadalupe Mtns. Nat. Park	TX Culberson Co. Guadalupe N. P., Pine Springs	TX Jeff Davis Co. Indian Lodge, Davis Mtns. St. Pk.	TX Jeff Davis Co. Courthouse, Ft. Davis	TX Jeff Davis Co. 13 mi. S Ft. Davis	TX Jeff Davis Co. vic. Ft. Davis St. Pk.	TX Jeff Davis Co. vic. Davis Mts.	TX Jeff Davis Co. I-10, 4 mi. E of Kent
No. S	Orizal	1 T	8 T		1 T	1 I	1 I	1 I	1 1	1 I	1 I	2 T	3 T	1 1

Specimens reviewed from collections of: ASUT, CSUC, CSWC, CUIC, DACC, DCCC, EMEC, HAHC, JHUC, JEW, LACM, MCZC, MTEC, OSUC, RACC, SEMC, TAMU, UAIC, UCRC, UNSM, USNM, WBWC.